#### **Corporate and Community Services Department**

Council Headquarters, Eastwood Park, Giffnock, East Renfrewshire, G46 6UG

Phone: 0141 577 3000 Fax: 0141 577 3834 website: www.eastrenfrewshire.gov.uk

Date: 29 November 2019

When calling please ask for: Paul O'Neil (Tel No. 0141 577 3011)

e-mail:- paul.o'neil@eastrenfrewshire.gov.uk

TO: Councillors A Ireland (Chair), B Cunningham (Vice Chair), A Convery, J Fletcher,

J McLean, S Miller and J Swift.

#### LOCAL REVIEW BODY

A meeting of the Local Review Body will be held in the Council Offices, Main Street Barrhead on Wednesday, 4 December 2019 at 2.30pm or if later at the conclusion of the Planning Applications Committee which begins at 2.00pm.

The agenda of business is as shown below.

#### PLEASE NOTE THE CHANGE OF VENUE FOR THE MEETING


#### Caroline Innes

C INNES
DEPUTY CHIEF EXECUTIVE

#### **AGENDA**

- 1. Report apologies for absence.
- 2. Declarations of Interest.
- 3. Notice of Review Review 2019/20 Erection of Upper Floor Side Extension and Two Storey Rear Extension at 93 Cunningham Drive, Giffnock (Ref No:- 2019/0272/TP) Report by Deputy Chief Executive (copy attached, pages 3 44).
- 4. Notice of Review Review 2019/22 Installation of Dormer Window at Side; Enlargement and Linking of Existing Side and Rear Dormer Windows at 51 Netherhill Avenue, Netherlee (Ref No:- 2019/0404/TP) Report by Deputy Chief Executive (copy attached, pages 45 94).

This document can be explained to you in other languages and can be provided in alternative formats such as large print and Braille. For further information, please contact Customer First on 0141 577 3001 or email customerservices@eastrenfrewshire.gov.uk



#### EAST RENFREWSHIRE COUNCIL

#### **LOCAL REVIEW BODY**

#### 4 December 2019

#### Report by Deputy Chief Executive

#### REVIEW OF CASE - REVIEW/2019/20

## ERECTION OF UPPER FLOOR SIDE EXTENSION AND TWO STOREY REAR EXTENSION AT 93 CUNNINGHAM DRIVE, GIFFNOCK

#### **PURPOSE OF REPORT**

1. The purpose of the report is to present the information currently available to allow a review of the non-determination of the application for planning permission as detailed below. A determination should have been made by officers, in terms of the Scheme of Delegation made in terms of Section 43A of the Town and Country Planning (Scotland) Act 1997 as amended by the Planning etc (Scotland) Act 2006.

#### **DETAILS OF APPLICATION**

**2.** Application type: Full Planning Permission (Ref No:- 2019/0272/TP).

Applicant: Mr Joseph Madden.

Proposal: Erection of upper floor side extension and two storey rear

extension.

Location: 93 Cunningham Drive, Giffnock.

Council Area/Ward: Giffnock and Thornliebank (Ward 3).

#### **REASON FOR REQUESTING REVIEW**

**3.** The applicant has requested a review on the grounds that the Council's Appointed Officer refused the application.

#### **RECOMMENDATIONS**

- 4. The Local Review Body is asked:-
  - (a) to consider whether it has sufficient information to allow it to proceed to determine the review without further procedure and, if so, that it proceeds to determine the application under review; or
  - (b) that in the event that further procedure is required to allow it to determine the review, consider:-
    - (i) what further information is required, which parties are to be asked to provide the information and the date by which this is to be provided; and/or;

(ii) what procedure or combination of procedures are to be followed in determining the review.

#### **BACKGROUND**

- 5. At the meeting of the Council on 29 April 2009, consideration was given to a report by the Director of Environment seeking the adoption of a new Scheme of Delegation in terms of the new Section 43A of the Town and Country Planning (Scotland) Act 1997, subject to approval of the scheme by Scottish Ministers.
- 6. The report provided details of the new hierarchy of developments that took effect from 6 April 2009 explaining that the Scheme of Delegation related to those applications within the "local development" category as set out in the Town and Country Planning (Hierarchy of Development) (Scotland) Regulations 2009, but would in future be determined by an "appointed officer". In the Council's case this would be either the Director of Environment or the Head of Roads, Planning and Transportation Service now designated the Head of Environment (Operations).
- 7. The report highlighted that historically appeals against planning decisions were dealt with by Scottish Ministers. However, following the introduction of the new planning provisions with came into effect on 3 August 2009 all appeals against decisions made in respect of local developments under delegated powers would be heard by a Local Review Body. The Local Review Body would also deal with cases where the appointed officer had failed to determine an application within two months from the date it was lodged.

#### NOTICE OF REVIEW - STATEMENT OF REASONS FOR REQUIRING THE REVIEW

- **8.** The applicant in submitting the review has stated the reasons for requiring the review of the determination of the application. A copy of the applicant's Notice of Review and Statement of Reasons is attached as Appendix 5.
- **9.** The applicant is entitled to state a preference for the procedure (or combination of procedures) to be followed by the Local Review Body in the determination of the review and has indicated that his stated preference is the assessment of the review documents only, with no further procedure.
- **10.** The Local Review Body is not bound to accede to the applicant's request as to how it will determine the review and will itself decide what procedure will be used in this regard.
- **11.** However, at the meeting of the Local Review Body on 10 August 2016, it was decided that the Local Review Body would carry out unaccompanied site inspections for every review case it received prior to the cases being given initial consideration at a meeting of the Local Review Body.
- **12.** In accordance with the above decision, the Local Review Body will carry out an unaccompanied site inspection on Wednesday, 4 December 2019 immediately before the meeting of the Local Review Body which begins at 2.30pm.

#### INFORMATION AVAILABLE TO ALLOW REVIEW OF APPLICATION

**13.** Section 43B of the Planning etc (Scotland) Act 2006 restricts the ability of parties to introduce new material at the review stage. The Local Review Body is advised that the focus of the review should, therefore, be on the material which was before the officer who dealt with the application under the Scheme of Delegation.

- **14.** The information detailed below is appended to this report to assist the Local Review Body in carrying out the review of the decision taken by the Appointed Officer:-
  - (a) Application for planning permission Appendix 1 (Pages 7 16);
  - (b) Copies of Objections/Representations Appendix 2 (Pages 17 20);
  - (c) Report of Handling by the planning officer under the Scheme of Delegation Appendix 3 (Pages 21 28);
  - (d) Decision notice and reasons for refusal Appendix 4 (Pages 29 32); and
  - A copy of the applicant's Notice of Review and Statement of Reasons (d)
  - Appendix 5 (Pages 33 40).
- **15.** The applicant has also submitted the drawings listed below (available for inspection within the Planning Division of the Environment Department prior to the meeting and for reference at the meeting) and these are attached as Appendix 6 (Pages 41 44).
  - (a) Exiting Plans; and
  - (b) Refused Location Plan and Proposed Drawings L002B.
- **16.** The Local Review Body is advised that initial consultation responses and representations received if any, relating to the application will be listed in the planning officer's Report of Handling.
- **17.** All the documents referred to in this report can be viewed online on the Council's website at <a href="https://www.eastrenfrewshire.gov.uk">www.eastrenfrewshire.gov.uk</a>.

#### **RECOMMENDATIONS**

- **18.** The Local Review Body is asked to:-
  - (a) consider whether it has sufficient information to allow it to proceed to determine the review without further procedure and, if so, that:-
    - (i) it proceeds to determine whether the decisions taken in respect of the application under review should be upheld, reversed or varied; and
    - (ii) in the event that the decision is reversed or varied, the reasons and the detailed conditions to be attached to the decision letter are agreed.
  - (b) In the event that further procedure is required to allow it to determine the review, consider:-
    - (i) what further information is required, which parties are to be asked to provide the information and the date by which this is to be provided; and/or;
    - (ii) what procedure or combination of procedures are to be followed in determining the review.

Report Author: Paul O'Neil


Director - Caroline Innes, Deputy Chief Executive

Paul O'Neil, Committee Services Officer e-mail: paul.o'neil@eastrenfrewshire.gov.uk Tel: 0141 577 3011

Date:- November 2019

**APPENDIX 1** 

## APPLICATION FOR PLANNING PERMISSION





2 Spiersbridge Way Thornliebank G46 8NG Tel: 0141 577 3001 Email: planning@eastrenfrewshire.gov.uk

Applications cannot be validated until all the necessary documentation has been submitted and the required fee has been paid.

Thank you for completing this application form:

ONLINE REFERENCE

100160241-001

The online reference is the unique reference for your online form only. The Planning Authority will allocate an Application Number when your form is validated. Please quote this reference if you need to contact the planning Authority about this application.

| Type of Application   |
|---|
| What is this application for? Please select one of the following: *   |
| Application for planning permission (including changes of use and surface mineral working).   |
| Application for planning permission in principle.   |
| Further application, (including renewal of planning permission, modification, variation or removal of a planning condition etc)   |
| Application for Approval of Matters specified in conditions.  |
| Description of Proposal   |
| Please describe the proposal including any change of use: * (Max 500 characters)  |
| Proposed side and rear extension two storey   |
| Is this a temporary permission? *   |
| If a change of use is to be included in the proposal has it already taken place?  (Answer 'No' if there is no change of use.) *   |
| Has the work already been started and/or completed? *   |
| No □ Yes – Started □ Yes - Completed  |
| Applicant or Agent Details  |
| Are you an applicant or an agent? * (An agent is an architect, consultant or someone else acting on behalf of the applicant in connection with this application)  Applicant Applicant |
| on behalf of the applicant in connection with this application)   |

| Agent Details  |                      |  |                    |  |
|--|----------------------|--|--------------------|--|
| Please enter Agent details   |                      |  |                    |  |
| Company/Organisation:  |                      |  |                    |  |
| Ref. Number:   |                      | You must enter a Building Name or Number, or both: * |                    |  |
| First Name: *  | Craig                | Building Name:                                       |                    |  |
| Last Name: *   | Dunn                 | Building Number:                                     | 60                 |  |
| Telephone Number: *  | 07990665950          | Address 1<br>(Street): *                             | 60 Rossendale Road |  |
| Extension Number:  |                      | Address 2:   |                    |  |
| Mobile Number:   |                      | Town/City: *   | Glasgow            |  |
| Fax Number:  |                      | Country: *   | United Kingdom     |  |
|  |                      | Postcode: *  | G41 3RH            |  |
| Email Address: *   | craigsdunn@gmail.com |  |                    |  |
| Is the applicant an individual or an organisation/corporate entity? *  Individual  Organisation/Corporate entity |                      |  |                    |  |
| <b>Applicant Det</b>   | ails                 |  |                    |  |
| Please enter Applicant de  | etails               |  |                    |  |
| Title:   | Mr                   | You must enter a Building Name or Number, or both: * |                    |  |
| Other Title:   |                      | Building Name:                                       |                    |  |
| First Name: *  | Joseph               | Building Number:                                     | 93                 |  |
| Last Name: *   | Madden               | Address 1<br>(Street): *                             | Cunningham Drive   |  |
| Company/Organisation   |                      | Address 2:   |                    |  |
| Telephone Number: *  |                      | Town/City: *   | Glasgow            |  |
| Extension Number:  |                      | Country: *   | UK                 |  |
| Mobile Number:   |                      | Postcode: *  | G46 6EW            |  |
| Fax Number:  |                      |  |                    |  |
| Email Address: *   |                      |  |                    |  |

| Site Address Details   |   |      |  |  |
|--|---|------|--|--|
| Planning Authority:  | Planning Authority: East Renfrewshire Council |      |  |  |
| Full postal address of th  | he site (including postcode where available): |      |  |  |
| Address 1:   | 91 CUNNINGHAM DRIVE                           |      |  |  |
| Address 2:   | GIFFNOCK                                      |      |  |  |
| Address 3:   |   |      |  |  |
| Address 4:   |   |      |  |  |
| Address 5:   |   |      |  |  |
| Town/City/Settlement:  | GLASGOW                                       |      |  |  |
| Post Code:   | G46 6EW                                       |      |  |  |
| Please identify/describe   | e the location of the site or sites           |      |  |  |
| Northing   | 659182 Easting 257235                         |      |  |  |
| Pre-Applicati  | tion Discussion                               |      |  |  |
|  | our proposal with the planning authority? *   | ⊠ No |  |  |
| Site Area  |   |      |  |  |
| Please state the site are  | rea: 347.00                                   |      |  |  |
| Please state the measurement type used: Hectares (ha) Square Metres (sq.m) |   |      |  |  |
| Existing Use   |   |      |  |  |
| Please describe the current or most recent use: * (Max 500 characters)     |   |      |  |  |
| rESIDENTIAL DWELLING   |   |      |  |  |
| Access and Parking   |   |      |  |  |
| Are you proposing a new altered vehicle access to or from a public road? * |   |      |  |  |

| Are you proposing any change to public paths, public rights of way or affecting any public right of access? * Yes X No  |     |                 |  |
|---|-----|-----------------|--|
| If Yes please show on your drawings the position of any affected areas highlighting the changes you propose to make, including arrangements for continuing or alternative public access.  |     |                 |  |
| How many vehicle parking spaces (garaging and open parking) currently exist on the application Site?  | 1   |                 |  |
| How many vehicle parking spaces (garaging and open parking) do you propose on the site (i.e. the Total of existing and any new spaces or a reduced number of spaces)? *   | 1   |                 |  |
| Please show on your drawings the position of existing and proposed parking spaces and identify if these are for the use of particular types of vehicles (e.g. parking for disabled people, coaches, HGV vehicles, cycles spaces).                         |     |                 |  |
| Water Supply and Drainage Arrangements  |     |                 |  |
| Will your proposal require new or altered water supply or drainage arrangements? *  |     | Yes X No        |  |
| Do your proposals make provision for sustainable drainage of surface water?? * (e.g. SUDS arrangements) *   |     | ☐ Yes ☒ No      |  |
| Note:-  |     |                 |  |
| Please include details of SUDS arrangements on your plans   |     |                 |  |
| Selecting 'No' to the above question means that you could be in breach of Environmental legislation.  |     |                 |  |
| Are you proposing to connect to the public water supply network? *  |     |                 |  |
| ▼ Yes   |     |                 |  |
| No, using a private water supply  |     |                 |  |
| ☐ No connection required  If No, using a private water supply, please show on plans the supply and all works needed to provide it (on or off site).   |     |                 |  |
| Assessment of Flood Risk  |     |                 |  |
| Is the site within an area of known risk of flooding? *   | Yes | No □ Don't Know |  |
| If the site is within an area of known risk of flooding you may need to submit a Flood Risk Assessment before your application can be determined. You may wish to contact your Planning Authority or SEPA for advice on what information may be required. |     |                 |  |
| Do you think your proposal may increase the flood risk elsewhere? *   | Yes | No Don't Know   |  |
| Trees   |     |                 |  |
| Are there any trees on or adjacent to the application site? *   |     | X Yes ☐ No      |  |
| If Yes, please mark on your drawings any trees, known protected trees and their canopy spread close to the proposal site and indicate if any are to be cut back or felled.  |     |                 |  |
| Waste Storage and Collection  |     |                 |  |
| Do the plans incorporate areas to store and aid the collection of waste (including recycling)? *  |     | Yes X No        |  |

| If Yes or No, please provide further details: * (Max 500 characters)  |                                  |  |
|---|----------------------------------|--|
| PROVISION ALREADY IN PLACE  |                                  |  |
| FROVISION ALREADT IN FLACE  |                                  |  |
|   |                                  |  |
|   |                                  |  |
| Residential Units Including Conversion  |                                  |  |
| Does your proposal include new or additional houses and/or flats? *   | ☐ Yes ☒ No                       |  |
| All Types of Non Housing Development – Proposed No  | ew Floorspace                    |  |
| Does your proposal alter or create non-residential floorspace? *  | ☐ Yes ☒ No                       |  |
| Schedule 3 Development  |                                  |  |
| Does the proposal involve a form of development listed in Schedule 3 of the Town and Country Planning (Development Management Procedure (Scotland) Regulations 2013 *   | ☐ Yes ☒ No ☐ Don't Know          |  |
| If yes, your proposal will additionally have to be advertised in a newspaper circulating in the area of th authority will do this on your behalf but will charge you a fee. Please check the planning authority's we fee and add this to your planning fee. |                                  |  |
| If you are unsure whether your proposal involves a form of development listed in Schedule 3, please contess before contacting your planning authority.  | check the Help Text and Guidance |  |
| Planning Service Employee/Elected Member Interest   |                                  |  |
| Is the applicant, or the applicant's spouse/partner, either a member of staff within the planning service elected member of the planning authority? *   | or an Yes 🗵 No                   |  |
| Certificates and Notices  |                                  |  |
| CERTIFICATE AND NOTICE UNDER REGULATION 15 – TOWN AND COUNTRY PLANNING (DEVELOPMENT MANAGEMENT PROCEDURE) (SCOTLAND) REGULATION 2013  |                                  |  |
| One Certificate must be completed and submitted along with the application form. This is most usually Certificate B, Certificate C or Certificate E.  | Certificate A, Form 1,           |  |
| Are you/the applicant the sole owner of ALL the land? *   | X Yes ☐ No                       |  |
| Is any of the land part of an agricultural holding? *   | ☐ Yes ☒ No                       |  |
| Certificate Required  |                                  |  |
| The following Land Ownership Certificate is required to complete this section of the proposal:  |                                  |  |
| Certificate A   |                                  |  |

### **Land Ownership Certificate**


| Certificate and Notice under Regulation 15 of the Town and Country Planning (Development Management Procedure) (Scotland) Regulations 2013   |  |  |  |  |
|--|--|--|--|--|
| Certificate A  |  |  |  |  |
| I hereby certify that  | -  |  |  |  |
| lessee under a leas  | er than myself/the applicant was an owner (Any person who, in respect of any part of the land, is the owner or is the se thereof of which not less than 7 years remain unexpired.) of any part of the land to which the application relates at a period of 21 days ending with the date of the accompanying application. |  |  |  |
| (2) - None of the lar  | nd to which the application relates constitutes or forms part of an agricultural holding   |  |  |  |
|  |  |  |  |  |
| Signed:  | Craig Dunn   |  |  |  |
| On behalf of:  | Mr Joseph Madden   |  |  |  |
| Date:  | 02/05/2019   |  |  |  |
|  | ☑ Please tick here to certify this Certificate. *  |  |  |  |
| Checklist -  | - Application for Planning Permission  |  |  |  |
| Town and Country   | Planning (Scotland) Act 1997   |  |  |  |
| The Town and Cou   | ntry Planning (Development Management Procedure) (Scotland) Regulations 2013   |  |  |  |
| in support of your a   | noments to complete the following checklist in order to ensure that you have provided all the necessary information pplication. Failure to submit sufficient information with your application may result in your application being deemed g authority will not start processing your application until it is valid.     |  |  |  |
| that effect? *   | application where there is a variation of conditions attached to a previous consent, have you provided a statement to  Not applicable to this application  |  |  |  |
|  |  |  |  |  |
| you provided a state   | cation for planning permission or planning permission in principal where there is a crown interest in the land, have ement to that effect? *  Not applicable to this application   |  |  |  |
| c) If this is an application for planning permission, planning permission in principle or a further application and the application is for development belonging to the categories of national or major development (other than one under Section 42 of the planning Act), have you provided a Pre-Application Consultation Report? *  Yes No Not applicable to this application                                       |  |  |  |  |
| Town and Country Planning (Scotland) Act 1997  |  |  |  |  |
| The Town and Country Planning (Development Management Procedure) (Scotland) Regulations 2013   |  |  |  |  |
| d) If this is an application for planning permission and the application relates to development belonging to the categories of national or major developments and you do not benefit from exemption under Regulation 13 of The Town and Country Planning (Development Management Procedure) (Scotland) Regulations 2013, have you provided a Design and Access Statement? *  Yes No Not applicable to this application |  |  |  |  |
| e) If this is an application for planning permission and relates to development belonging to the category of local developments (subject to regulation 13. (2) and (3) of the Development Management Procedure (Scotland) Regulations 2013) have you provided a Design Statement? *  |  |  |  |  |
| ☐ Yes ☐ No ☒ Not applicable to this application  |  |  |  |  |
| f) If your application relates to installation of an antenna to be employed in an electronic communication network, have you provided an ICNIRP Declaration? *  Yes No Not applicable to this application  |  |  |  |  |
|  |  |  |  |  |

| g) If this is an application for planning permission, planning permission in principle, an application for approval of matters specified in conditions or an application for mineral development, have you provided any other plans or drawings as necessary:          |   |   |  |
|--|---|---|--|
| ⊠ Site Layout Plan or Block     Elevations.     ∏ Floor plans.     ☐ Cross sections.     ☐ Roof plan.     ☐ Master Plan/Framework     ☐ Landscape plan.     ☐ Photographs and/or phot     ☐ Other.   | Plan.<br>omontages.   |   |  |
| If Other, please specify: * (Ma  | ax 500 characters)  |   |  |
| Provide copies of the following  | g documents if applicable:  |   |  |
| A copy of an Environmental S A Design Statement or Design A Flood Risk Assessment. * A Drainage Impact Assessme Drainage/SUDS layout. * A Transport Assessment or T Contaminated Land Assessm Habitat Survey. * A Processing Agreement. * Other Statements (please spe | n and Access Statement. *  Int (including proposals for Sustainable Drainage Systems). * | ☐ Yes ☒ N/A |  |
| Declare - For A  | pplication to Planning Authority  |   |  |
|  | nat this is an application to the planning authority as described in this form. The linformation are provided as a part of this application.  | accompanying  |  |
| Declaration Name:  | Mr Craig Dunn   |   |  |
| Declaration Date:  | 02/05/2019  |   |  |
| Payment Details  | <b>3</b>  |   |  |
| Pay Direct   |   | Created: 02/05/2019 15:48   |  |



**APPENDIX 2** 

## **COPIES OF OBJECTIONS/REPRESENTATIONS**



91 Cunningham Drive Giffnock Glasgow G46 6JQ

Head of Operations
East Renfrewshire Council
2 Speirsbridge Way
Thornliebank
Glasgow G46 8NG
By Email: planning@eastrenfrewshire.gov.uk

Dear Sir

Planning Application Number 2019/0272/TP 93 Cunningham Drive, Giffnock, Glasgow G46 6EW

We are in receipt of the Notice to Neighbours dated 3 June 2019 in respect of the proposed two-storey side and rear extension to 93 Cunningham Drive. We are the current proprietors of the next-door property at 91 Cunningham Drive.

19

We would like to object to the proposed extension on the following grounds:-


- (i) The size of the extension is too large. We note that the guidance rules issued by the Council state that two-storey extensions should be 2 metres from the boundary line and not more than 4 metres from the rear elevation of the original house. The plans submitted for this application show the proposed extension as being straight down the boundary line and 4.3 metres from the rear elevation. We also believe that this would cover more than 50% of the garden ground.
- (ii) The proposed extension would completely overshadow our house and our garden and cut off our light. We feel that it would completely overwhelm our property.

We trust that you will take our objections into account when considering this application.

Yours faithfully


11/0/17

| Malcolm J McKee | Paula J McKee |
|-----------------|---------------|
| 11/1/10         | 11/6/16       |



**APPENDIX 3** 

## **REPORT OF HANDLING**



### REPORT OF HANDLING

Reference: 2019/0272/TP Date Registered: 30th May 2019

Application Type: Full Planning Permission This application is a Local Development

Ward: 3 -Giffnock And Thornliebank

Co-ordinates: 257231/:659185

Applicant/Agent: Applicant: Agent:

Mr Joseph Madden Craig Dunn

93 Cunningham Drive 60 Rossendale Road

Glasgow Glasgow

UK United Kingdom

G46 6EW G41 3RH

Proposal: Erection of upper floor side extension and two storey rear extension

Location: 93 Cunningham Drive

Giffnock

East Renfrewshire

G46 6EW

**CONSULTATIONS/COMMENTS:** None.

**PUBLICITY:** None.

SITE NOTICES: None.

**SITE HISTORY:** None.

#### **REPRESENTATIONS:**

One representation was received that raised concerns about the following:

Size of extension Position of extension Overshadowing/loss of light Loss of garden ground

**DEVELOPMENT PLAN & GOVERNMENT GUIDANCE:** See Appendix 1

**SUPPORTING REPORTS:** No reports have been submitted for consideration as part of this application.

#### ASSESSMENT:

The site is in an established residential area comprised of short rows of terraced properties that lie perpendicular to Cunningham Drive. It contains an end of terrace dwelling finished in brick, white painted render and concrete roof tiles. The dwelling has a single storey side extension which is 4.3 metres wide. Its rear elevation is south-west facing.

The proposal is for an upper storey side and two storey rear extension. The upper storey side extension would be the same width as the existing extension. It would have a pitched roof with a

lower ridgeline than the dwelling. The rear extension would have a hipped roof and be 9.4 metres wide and 4.3 metres deep.

The proposal is required to be assessed against Policies D1 and D14 of the adopted Local Development Plan and Supplementary Planning Guidance on Householder Design (SPG). It should complement the dwelling in terms of style, form and materials. It must not result in a significant loss of character to the surrounding area. It should be an appropriate size, scale and massing and the footprint of the original dwelling should not be exceeded by the combined floor area of extensions. The SPG contains specific criteria for side and rear extensions. The residential amenity of neighbouring properties should not be adversely affected by unreasonably restricting sunlight, daylight or privacy.

The side extension would be contrary to the specific SPG criteria because it would be more than 50% of the frontage of the dwelling. However, it is noted that the majority of the end of terrace properties bordering Cunningham Drive have two storey side extensions of a comparable size, scale and massing to that being proposed. It is therefore not considered that the side extension would be significantly out of keeping with the surrounding area. The rear extension is contrary to the specific SPG criteria as it would project from the rear elevation by more than 4 metres and would be hard onto the boundary with the adjoining neighbouring property.

Whilst there are other examples of large side extensions in the area, these properties do not have the addition of a large rear extension. Taken as a whole, it is considered that the proposal would be excessive in terms of size, scale and massing and would dominate and overwhelm the dwelling. The combined floor area of the extensions would be substantially more than the original dwelling. Furthermore, since the entire proposal would be visible from Cunningham Drive due to the orientation of the site, it is considered that it would significantly detract from the character of the area as it is would be significantly larger than surrounding terraced properties.

The proposal would raise no significant issues in terms of loss of privacy however it would have an adverse effect on the residential amenity of the adjoining property because it would unreasonably restrict daylight and sunlight. It is considered that the rear extension would significantly overshadow the adjoining property because of its orientation, depth, height and position on the shared boundary.

It is considered that the points raised in the representation relating to the size and position of the proposal and its impact on the residential amenity of the neighbouring property have been addressed above. It is not considered that the proposal would result in an unreasonable loss of garden ground.

It is noted that the proposed ground floor plan shows a porch that does not appear on the other plan or elevation drawings and is not referred to in the application form. It is not considered that this forms part of the proposal and has not been assessed.

To conclude, it is considered that the proposal would overwhelm and dominate the dwelling, significantly detract from the character of the area and have an adverse effect on the residential amenity of the neighbouring property. It is considered that the proposal is contrary to the Local Development Plan and that there are no material considerations that outweigh the policies.

**RECOMMENDATION:** Refuse

PLANNING OBLIGATIONS: None.

#### **REASONS FOR REFUSAL:**

- 1. The proposal is contrary to Policy D1 of the adopted East Renfrewshire Local Development Plan as, i) its size, scale and massing would be out of keeping with the surrounding terraced properties and would significantly detract from the character of the area and, ii) it would have an adverse effect on the residential amenity of the adjoining neighbouring property by unreasonably restricting daylight and sunlight.
- 2. The proposal is contrary to Policy D14 of the adopted East Renfrewshire Local Development Plan as its size and scale would be inappropriate to the dwelling and would significantly detract from its existing character.
- 3. The proposal is contrary to the Supplementary Planning Guidance on Householder Design as it would result in a two storey rear extension that would extend more than 4 metres from the rear elevation and be within 2 metres of the shared boundary, and the total combined floor space of extensions would exceed that of the original dwelling, all to the detriment of the residential amenity of the attached neighbouring property and to the character of the dwelling.

ADDITIONAL NOTES: None.

#### ADDED VALUE:

Improvements to the proposal were achieved at the pre-application stage.

#### **BACKGROUND PAPERS:**

Further information on background papers can be obtained from Mr David Haney on 0141 577 3854.

Ref. No.: 2019/0272/TP

(DAHA)

DATE: 26th July 2019

#### **DIRECTOR OF ENVIRONMENT**

Reference: 2019/0272/TP - Appendix 1

#### **DEVELOPMENT PLAN:**

#### **Strategic Development Plan**

This proposal raises no strategic issues in terms of the Glasgow and the Clyde Valley Strategic Development Plan and therefore the East Renfrewshire Local Plan is the relevant policy document

#### Adopted East Renfrewshire Local Development Plan

Policy D1

Detailed Guidance for all Development

Proposals for development should be well designed, sympathetic to the local area and demonstrate that the following criteria have been considered, and, where appropriate, met. In

some cases, where the criteria have not been met, a written justification will be required to assist with assessment.

- 1. The development should not result in a significant loss of character or amenity to the surrounding area;
- 2. The proposal should be of a size, scale, massing and density that is in keeping with the buildings in the locality and should respect local architecture, building form, design, and materials;
- 3. The amenity of neighbouring properties should not be adversely affected by unreasonably restricting their sunlight or privacy. Additional guidance on this issue is available in the Daylight and Sunlight Design Guide Supplementary Planning Guidance;
- 4. The development should not impact adversely on landscape character or the green network, involve a significant loss of trees or other important landscape, greenspace or biodiversity features;
- 5. Developments should incorporate green infrastructure including access, landscaping, greenspace, water management and Sustainable Urban Drainage Systems at the outset of the design process. Where appropriate, new tree or shrub planting should be incorporated using native species. The physical area of any development covered by impermeable surfaces should be kept to a minimum to assist with flood risk management. Further guidance is contained within the Green Network and Environmental Management Supplementary Planning Guidance;
- 6. Development should create safe and secure environments that reduce the scope for anti-social behaviour and fear of crime;
- 7. Developments must be designed to meet disability needs and include provision for disabled access within public areas;
- 8. The Council will not accept 'backland' development, that is, development without a road frontage;
- Parking and access requirements of the Council should be met in all development and appropriate mitigation measures should be introduced to minimise the impact of new development. Development should take account of the principles set out in 'Designing Streets';
- 10. Development should minimise the extent of light pollution caused by street and communal lighting and any floodlighting associated with the development;
- 11. Developments should include provision for the recycling, storage, collection and composting of waste materials;
- 12. Where possible, all waste material arising from construction of the development should be retained on-site for use as part of the new development;
- 13. Where applicable, new development should take into account the legacy of former mining activity:
- 14. Development should enhance the opportunity for and access to sustainable transportation, including provision for bus infrastructure, and particularly walking and cycle opportunities including cycle parking and provision of facilities such as showers/lockers, all where appropriate. The Council will not support development on railways solums or other development that would remove opportunities to enhance pedestrian and cycle access unless mitigation measures have been demonstrated;
- 15. The Council requires the submission of a design statement for national and major developments. Design statements must also be submitted in cases where a local development relates to a site within a conservation area or Category A listed building in

- line with Planning Advice Note 68: Design Statements.
- 16. Where applicable, developers should explore opportunities for the provision of digital infrastructure to new homes and business premises as an integral part of development.

#### Policy D14

Extensions to Existing Buildings and Erection of Outbuildings and Garages Any extensions must complement the existing character of the property, particularly in terms of style, form and materials.

The size, scale and height of any development must be appropriate to the existing building. In most circumstances, pitched roofs utilising slates or tiles to match the existing house will be the appropriate roof type. Alternatives, such as flat roofs or green roofs, will be considered on a site specific basis.

Side extensions should not create an unbroken or terraced appearance.

The development should avoid over-development of the site by major loss of existing garden space.


Dormer windows should not in general dominate the existing roof, nor rise above or break the existing ridgeline or hip of the roof, and should be finished in materials to match existing roof finishes.

The above are broad requirements and these are further defined in the Householder Design Guide Supplementary Planning Guidance.

#### **GOVERNMENT GUIDANCE:**

Given the size and scale of the development it is not considered that government guidance is a relevant material consideration.

#### Finalised 26/07/19 AC(3)



# DECISION NOTICE AND REASONS FOR REFUSAL



#### TOWN AND COUNTRY PLANNING (SCOTLAND) ACT 1997 (AS AMENDED BY THE PLANNING ETC (SCOTLAND) ACT 2006) TOWN AND COUNTRY PLANNING (DEVELOPMENT MANAGEMENT PROCEDURE) (SCOTLAND) REGULATIONS 2013

#### REFUSAL OF PLANNING PERMISSION

Ref. No. 2019/0272/TP

Applicant: Mr Joseph Madden 93 Cunningham Drive Glasgow

UK

G46 6EW

Agent:

Craig Dunn

60 Rossendale Road

Glasdow

United Kingdom

G41 3RH

With reference to your application which was registered on 30th May 2019 for planning permission under the abovementioned Act and Regulations for the following development, viz:-

#### Erection of upper floor side extension and two storey rear extension

#### at: 93 Cunningham Drive, Giffnock, East Renfrewshire, G46 6EW

the Council in exercise of their powers under the abovementioned Act and Regulations hereby refuse planning permission for the said development.

#### The reason(s) for the Council's decision are:-

- 1. The proposal is contrary to Policy D1 of the adopted East Renfrewshire Local Development Plan as, i) its size, scale and massing would be out of keeping with the surrounding terraced properties and would significantly detract from the character of the area and, ii) it would have an adverse effect on the residential amenity of the adjoining neighbouring property by unreasonably restricting daylight and sunlight.
- 2. The proposal is contrary to Policy D14 of the adopted East Renfrewshire Local Development Plan as its size and scale would be inappropriate to the dwelling and would significantly detract from its existing character.
- 3. The proposal is contrary to the Supplementary Planning Guidance on Householder Design as it would result in a two storey rear extension that would extend more than 4 metres from the rear elevation and be within 2 metres of the shared boundary, and the total combined floor space of extensions would exceed that of the original dwelling, all to the detriment of the residential amenity of the attached neighbouring property and to the character of the dwelling.

Dated 26th July 2019



Director of Environment East Renfrewshire Council 2 Spiersbridge Way, Spiersbridge Business Park. Thornliebank. G46 8NG Tel. No. 0141 577 3001

The following drawings/plans have been refused

| Plan Description | Drawing Number | Drawing Version | Date on Plan |
|------------------|----------------|-----------------|--------------|
| Plans Proposed   | L002 B         |                 |              |

## GUIDANCE NOTE FOR REFUSAL OF LOCAL DEVELOPMENTS DETERMINED UNDER DELEGATED POWERS

#### REVIEW BY EAST RENFREWSHIRE COUNCIL'S LOCAL REVIEW BODY

- 1. If the applicant is aggrieved by a decision to refuse permission (or by an approval subject to conditions), the applicant may require the planning authority to review the case under section 43A of the Town and Country Planning (Scotland) Act 1997 within three months from the date of this notice. A Notice of Review can be submitted online at <a href="https://www.eplanning.scotland.gov.uk">www.eplanning.scotland.gov.uk</a>. Please note that beyond the content of the appeal or review forms, <a href="https://www.eplanning.scotland.gov.uk">you cannot normally raise new matters</a> in support of an appeal or review, unless you can demonstrate that the matter could not have been raised before, or that its not being raised before is a consequence of exceptional circumstances. Following submission of the notice, you will receive an acknowledgement letter informing you of the date of the Local Review Body meeting or whether further information is required.
- 2. If permission to develop land is refused or granted subject to conditions and the owner of the land claims that the land has become incapable of reasonably beneficial use in its existing state and cannot be rendered capable of reasonably beneficial use by the carrying out of any development which has been or would be permitted, the owner of the land may serve on the planning authority a purchase notice requiring the purchase of the owner of the land's interest in the land in accordance with Part 5 of the Town and Country Planning (Scotland) Act 1997.

#### CONTACT DETAILS

East Renfrewshire Council Development Management Service 2 Spiersbridge Way, Spiersbridge Business Park, Thornliebank, G46 8NG

General Inquiry lines 0141 577 3895 or 0141 577 3878 Email planning@eastrenfrewshire.gov.uk

APPENDIX 5

# NOTICE OF REVIEW AND STATEMENT OF REASONS





2 Spiersbridge Way Thornliebank G46 8NG Tel: 0141 577 3001 Email: planning@eastrenfrewshire.gov.uk

Applications cannot be validated until all the necessary documentation has been submitted and the required fee has been paid.

Thank you for completing this application form:

ONLINE REFERENCE

100160241-004

The online reference is the unique reference for your online form only. The Planning Authority will allocate an Application Number when your form is validated. Please quote this reference if you need to contact the planning Authority about this application.

## **Applicant or Agent Details** Are you an applicant or an agent? \* (An agent is an architect, consultant or someone else acting □ Applicant ☒ Agent on behalf of the applicant in connection with this application) **Agent Details** Please enter Agent details Company/Organisation: Ref. Number: You must enter a Building Name or Number, or both: \* 60 Craig First Name: \* **Building Name:** Dunn Last Name: \* Building Number: Address 1 Rossendale Road Telephone Number: \* (Street): \* **Extension Number:** Address 2: Glasgow Town/City: \* Mobile Number: United Kingdom Fax Number: Country: \* G41 3RH Postcode: \* Email Address: \* Is the applicant an individual or an organisation/corporate entity? \* ☑ Individual ☐ Organisation/Corporate entity

| Applicant Details  |  |  |                  |  |  |
|--|--|--|------------------|--|--|
| Please enter Applicant details                             |  |  |                  |  |  |
| Title:   | Mr   | You must enter a Building Name or Number, or both: * |                  |  |  |
| Other Title:   |  | Building Name:                                       |                  |  |  |
| First Name: *  | Joseph                                       | Building Number:                                     | 93               |  |  |
| Last Name: *   | Madden                                       | Address 1<br>(Street): *                             | Cunningham Drive |  |  |
| Company/Organisation                                       |  | Address 2:   |                  |  |  |
| Telephone Number: *  |  | Town/City: *   | Glasgow          |  |  |
| Extension Number:  |  | Country: *   | UK               |  |  |
| Mobile Number:   |  | Postcode: *  | G46 6EW          |  |  |
| Fax Number:  |  |  |                  |  |  |
| Email Address: *   |  |  |                  |  |  |
| Site Address   | Details                                      |  |                  |  |  |
| Planning Authority:  | East Renfrewshire Council                    |  |                  |  |  |
| Full postal address of th                                  | e site (including postcode where available): |  |                  |  |  |
| Address 1:   | 91 CUNNINGHAM DRIVE                          |  |                  |  |  |
| Address 2:   | GIFFNOCK                                     |  |                  |  |  |
| Address 3:   |  |  |                  |  |  |
| Address 4:   |  |  |                  |  |  |
| Address 5:   |  |  |                  |  |  |
| Town/City/Settlement:                                      | GLASGOW                                      |  |                  |  |  |
| Post Code:   | G46 6EW                                      |  |                  |  |  |
| Please identify/describe the location of the site or sites |  |  |                  |  |  |
|  |  |  |                  |  |  |
|  |  |  |                  |  |  |
| Northing   | 659182                                       | Easting  | 257235           |  |  |

| Description of Proposal  |
|--|
| Description of Froposal  |
| Please provide a description of your proposal to which your review relates. The description should be the same as given in the application form, or as amended with the agreement of the planning authority: * (Max 500 characters)  |
| 2019/0272/TP Erection of upper floor side extension and single storey rear extension   |
| Type of Application  |
| What type of application did you submit to the planning authority? *   |
| Application for planning permission (including householder application but excluding application to work minerals).  Application for planning permission in principle.  Further application.  Application for approval of matters specified in conditions.   |
| What does your review relate to? *   |
| Refusal Notice.  Grant of permission with Conditions imposed.  No decision reached within the prescribed period (two months after validation date or any agreed extension) – deemed refusal.   |
|  |
| Statement of reasons for seeking review  |
| Statement of reasons for seeking review  You must state in full, why you are a seeking a review of the planning authority's decision (or failure to make a decision). Your statement must set out all matters you consider require to be taken into account in determining your review. If necessary this can be provided as a separate document in the 'Supporting Documents' section: * (Max 500 characters)   |
| You must state in full, why you are a seeking a review of the planning authority's decision (or failure to make a decision). Your statement must set out all matters you consider require to be taken into account in determining your review. If necessary this can be provided as a  |
| You must state in full, why you are a seeking a review of the planning authority's decision (or failure to make a decision). Your statement must set out all matters you consider require to be taken into account in determining your review. If necessary this can be provided as a separate document in the 'Supporting Documents' section: * (Max 500 characters)  Note: you are unlikely to have a further opportunity to add to your statement of appeal at a later date, so it is essential that you produce  |
| You must state in full, why you are a seeking a review of the planning authority's decision (or failure to make a decision). Your statement must set out all matters you consider require to be taken into account in determining your review. If necessary this can be provided as a separate document in the 'Supporting Documents' section: * (Max 500 characters)  Note: you are unlikely to have a further opportunity to add to your statement of appeal at a later date, so it is essential that you produce all of the information you want the decision-maker to take into account.  You should not however raise any new matter which was not before the planning authority at the time it decided your application (or at the time expiry of the period of determination), unless you can demonstrate that the new matter could not have been raised before that  |
| You must state in full, why you are a seeking a review of the planning authority's decision (or failure to make a decision). Your statement must set out all matters you consider require to be taken into account in determining your review. If necessary this can be provided as a separate document in the 'Supporting Documents' section: * (Max 500 characters)  Note: you are unlikely to have a further opportunity to add to your statement of appeal at a later date, so it is essential that you produce all of the information you want the decision-maker to take into account.  You should not however raise any new matter which was not before the planning authority at the time it decided your application (or at the time expiry of the period of determination), unless you can demonstrate that the new matter could not have been raised before that time or that it not being raised before that time is a consequence of exceptional circumstances.  amendments have been made to the proposals to align with the reasons for refusal and comply with policy. These were issued by email on 6th September following a telephone conversation with the planning officer on 5th September. The rear extension has been reduced to a single storey in order that there is no adverse effect on the residential amenity of adjoining neighbouring   |
| You must state in full, why you are a seeking a review of the planning authority's decision (or failure to make a decision). Your statement must set out all matters you consider require to be taken into account in determining your review. If necessary this can be provided as a separate document in the 'Supporting Documents' section: * (Max 500 characters)  Note: you are unlikely to have a further opportunity to add to your statement of appeal at a later date, so it is essential that you produce all of the information you want the decision-maker to take into account.  You should not however raise any new matter which was not before the planning authority at the time it decided your application (or at the time expiry of the period of determination), unless you can demonstrate that the new matter could not have been raised before that time or that it not being raised before that time is a consequence of exceptional circumstances.  In amendments have been made to the proposals to align with the reasons for refusal and comply with policy. These were issued by email on 6th September following a telephone conversation with the planning officer on 5th September. The rear extension has been reduced to a single storey in order that there is no adverse effect on the residential amenity of adjoining neighbouring property and the extension area has been reduced to extending only 4m from the existing rear elevation.  |
| You must state in full, why you are a seeking a review of the planning authority's decision (or failure to make a decision). Your statement must set out all matters you consider require to be taken into account in determining your review. If necessary this can be provided as a separate document in the 'Supporting Documents' section: * (Max 500 characters)  Note: you are unlikely to have a further opportunity to add to your statement of appeal at a later date, so it is essential that you produce all of the information you want the decision-maker to take into account.  You should not however raise any new matter which was not before the planning authority at the time it decided your application (or at the time expiry of the period of determination), unless you can demonstrate that the new matter could not have been raised before that time or that it not being raised before that time is a consequence of exceptional circumstances.   amendments have been made to the proposals to align with the reasons for refusal and comply with policy. These were issued by email on 6th September following a telephone conversation with the planning officer on 5th September. The rear extension has been reduced to a single storey in order that there is no adverse effect on the residential amenity of adjoining neighbouring property and the extension area has been reduced to extending only 4m from the existing rear elevation.  Have you raised any matters which were not before the appointed officer at the time the Determination on your application was made? *  If yes, you should explain in the box below, why you are raising the new matter, why it was not raised with the appointed officer before |


| Please provide a list of all supporting documents, materials and evidence which you wish to to rely on in support of your review. You can attach these documents electronically later in the   |  |               | d intend |  |  |
|--|--|---------------|----------|--|--|
| L003 - Proposed plans (rear single storey)   |  |               |          |  |  |
| Application Details  |  |               |          |  |  |
| Please provide details of the application and decision.  |  |               |          |  |  |
| What is the application reference number? *  | 2019/0272/TP   |               |          |  |  |
| What date was the application submitted to the planning authority? *   | 30/05/2019   |               |          |  |  |
| What date was the decision issued by the planning authority? *   | 26/07/2019   |               |          |  |  |
| Review Procedure   |  |               |          |  |  |
| The Local Review Body will decide on the procedure to be used to determine your review an process require that further information or representations be made to enable them to determ required by one or a combination of procedures, such as: written submissions; the holding of inspecting the land which is the subject of the review case.   | nine the review. Further                                   | information r |          |  |  |
| Can this review continue to a conclusion, in your opinion, based on a review of the relevant in parties only, without any further procedures? For example, written submission, hearing sess of Yes No  |  | yourself and  | other    |  |  |
| In the event that the Local Review Body appointed to consider your application decides to ins  | spect the site, in your op                                 | oinion:       |          |  |  |
| Can the site be clearly seen from a road or public land? *   | Can the site be clearly seen from a road or public land? * |               |          |  |  |
| Is it possible for the site to be accessed safely and without barriers to entry? *   |  |               |          |  |  |
| Checklist – Application for Notice of Review   |  |               |          |  |  |
| Please complete the following checklist to make sure you have provided all the necessary in to submit all this information may result in your appeal being deemed invalid.   | formation in support of                                    | your appeal.  | Failure  |  |  |
| Have you provided the name and address of the applicant?. *  | 🛛 Yes 🗌 N  | No            |          |  |  |
| Have you provided the date and reference number of the application which is the subject of treview? $^{\star}$   | his 🗵 Yes 🗌 N  | No.           |          |  |  |
| If you are the agent, acting on behalf of the applicant, have you provided details of your name and address and indicated whether any notice or correspondence required in connection with the review should be sent to you or the applicant? *  |  |               |          |  |  |
| Have you provided a statement setting out your reasons for requiring a review and by what procedure (or combination of procedures) you wish the review to be conducted? $^{\star}$   | 🗵 Yes 🗌 N  | 10            |          |  |  |
| Note: You must state, in full, why you are seeking a review on your application. Your statemer require to be taken into account in determining your review. You may not have a further opport at a later date. It is therefore essential that you submit with your notice of review, all necessary on and wish the Local Review Body to consider as part of your review.   | ortunity to add to your st                                 | atement of re | eview    |  |  |
| Please attach a copy of all documents, material and evidence which you intend to rely on (e.g. plans and Drawings) which are now the subject of this review *  | ⊠ Yes □ N  | Ю             |          |  |  |
| Note: Where the review relates to a further application e.g. renewal of planning permission or planning condition or where it relates to an application for approval of matters specified in coapplication reference number, approved plans and decision notice (if any) from the earlier coapplication reference number, approved plans and decision notice (if any) from the earlier coapplication reference number, approved plans and decision notice (if any) from the earlier coapplication reference number, approved plans and decision notice (if any) from the earlier coapplication reference number, approved plans and decision notice (if any) from the earlier coapplication reference number, approved plans and decision notice (if any) from the earlier coapplication reference number, approved plans and decision notice (if any) from the earlier coapplication reference number, approved plans and decision notice (if any) from the earlier coapplication reference number (if any) from the earlier (if any | nditions, it is advisable t                                |               |          |  |  |

# **Declare - Notice of Review**


I/We the applicant/agent certify that this is an application for review on the grounds stated.

Declaration Name: Mr Craig Dunn

Declaration Date: 25/10/2019



# PLANS/PHOTOGRAPHS/DRAWINGS







# EAST RENFREWSHIRE COUNCIL

### LOCAL REVIEW BODY

4 December 2019

# Report by Deputy Chief Executive

# REVIEW OF CASE - REVIEW/2019/22

# INSTALLATION OF DORMER WINDOW AT SIDE; ENLARGEMENT AND LINKING OF EXISTING SIDE AND REAR DORMER WINDOWS AT 51 NETHERHILL AVENUE, NETHERLEE

#### **PURPOSE OF REPORT**

1. The purpose of the report is to present the information currently available to allow a review of the decision taken by officers, in terms of the Scheme of Delegation made in terms of Section 43A of the Town and Country Planning (Scotland) Act 1997 as amended by the Planning etc (Scotland) Act 2006 in respect of the application detailed below.

#### **DETAILS OF APPLICATION**

**2.** Application type: Full Planning Permission (Ref No:- 2019/0404/TP).

Applicant: Mr Scott Macleod.

Proposal: Installation of dormer window at side; enlargement and linking

of existing side and rear dormer windows.

Location: 51 Netherhill Avenue, Netherlee.

Council Area/Ward: Clarkston, Netherlee and Williamwood (Ward 4).

# **REASON FOR REQUESTING REVIEW**

**3.** The applicant has requested a review on the grounds that the Council's Appointed Officer refused the application.

### **RECOMMENDATIONS**

- **4.** The Local Review Body is asked to:-
  - (a) consider whether it has sufficient information to allow it to proceed to determine the review without further procedure and, if so, that:-
    - (i) it proceeds to determine whether the decision taken in respect of the application under review should be upheld, reversed or varied; and
    - (ii) in the event that the decision is reversed or varied, the reasons and the detailed conditions to be attached to the decision letter are agreed.

- (b) In the event that further procedure is required to allow it to determine the review, consider:-
  - (i) what further information is required, which parties are to be asked to provide the information and the date by which this is to be provided; and/or;
  - (ii) what procedure or combination of procedures are to be followed in determining the review.

#### BACKGROUND

- 5. At the meeting of the Council on 29 April 2009, consideration was given to a report by the Director of Environment seeking the adoption of a new Scheme of Delegation in terms of the new Section 43A of the Town and Country Planning (Scotland) Act 1997, subject to approval of the scheme by Scottish Ministers.
- 6. The report provided details of the new hierarchy of developments that took effect from 6 April 2009 explaining that the Scheme of Delegation related to those applications within the "local development" category as set out in the Town and Country Planning (Hierarchy of Development) (Scotland) Regulations 2009, but would in future be determined by an "appointed officer". In the Council's case this would be either the Director of Environment or the Head of Roads, Planning and Transportation Service now designated the Head of Environment (Operations).
- 7. The report highlighted that historically appeals against planning decisions were dealt with by Scottish Ministers. However, following the introduction of the new planning provisions with came into effect on 3 August 2009 all appeals against decisions made in respect of local developments under delegated powers would be heard by a Local Review Body. The Local Review Body would also deal with cases where the appointed officer had failed to determine an application within two months from the date it was lodged.

# NOTICE OF REVIEW - STATEMENT OF REASONS FOR REQUIRING THE REVIEW

- **8.** The applicant in submitting the review has stated the reasons for requiring the review of the determination of the application. A copy of the applicant's Notice of Review and Statement of Reasons is attached as Appendix 4.
- 9. The applicant is entitled to state a preference for the procedure (or combination of procedures) to be followed by the Local Review Body in the determination of the review and has indicated that his stated preference is the assessment of the review documents only, with no further procedure.
- **10.** The Local Review Body is not bound to accede to the applicants' request as to how it will determine the review and will itself decide what procedure will be used in this regard.
- **11.** However, at the meeting of the Local Review Body on 10 August 2016, it was decided that the Local Review Body would carry out unaccompanied site inspections for every review case it received prior to the cases being given initial consideration at a meeting of the Local Review Body.
- **12.** In accordance with the above decision, the Local Review Body will carry out an unaccompanied site inspection on Wednesday, 4 December 2019 immediately before the meeting of the Local Review Body which begins at 2.30pm.

# INFORMATION AVAILABLE TO ALLOW REVIEW OF APPLICATION

- **13.** Section 43B of the Planning etc (Scotland) Act 2006 restricts the ability of parties to introduce new material at the review stage. The Local Review Body is advised that the focus of the review should, therefore, be on the material which was before the officer who dealt with the application under the Scheme of Delegation.
- **14.** However, the applicant has submitted new information which was not available to the Appointed Officer at the time the determination of the application was made. The new information relates to photographs including an aerial photograph.
- **15.** Members are advised that Section 43B of The Town and Country Planning (Scotland) Act 1997 as amended by the Planning etc (Scotland) Act 2006 states that:-
  - "43B Matters which may be raised in a review under section 43A(8)
    - (1) In a review under section 43A(8), a party to the proceedings is not to raise any matter which was not before the appointed person at the time the determination reviewed was made unless that party can demonstrate—
      - (a) that the matter could not have been raised before that time, or
      - (b) that its not being raised before that time was a consequence of exceptional circumstances.
    - (2) Nothing in subsection (1) affects any requirement or entitlement to have regard to—
      - (a) the provisions of the development plan, or
      - (b) any other material consideration."
- **16.** The applicant has been given an opportunity to explain why the information was not made available to the Appointed Officer at the time the application was determined.
- 17. In reply, the applicants' agent has advised that there were many such extensions in the local area and almost every property has had an extension. The agent did not speak to a Planning Officer as the number of other properties with similar type extensions in the roof supported the proposal being put forward. The photographs simply show other properties in the area with similar extensions.
- **18.** The Local Review Body must decide whether the new information should be considered as part of the review. In the event that it does, it is recommended, in the interests of equality of opportunity to all parties that the Appointed Officer be given the opportunity to comment on the new information.
- **19.** Members should note that the new information has been excluded from the applicants' submission.
- **20.** The information detailed below is appended to this report to assist the Local Review Body in carrying out the review of the decision taken by the Appointed Officer:-
  - (a) Application for planning permission Appendix 1 (Pages 51 60);
  - (b) Report of Handling by the planning officer under the Scheme of Delegation Appendix 2 (Pages 61 68);
  - (c) Decision notice and reasons for refusal Appendix 3 (Pages 69 72); and

- (d) A copy of the applicant's Notice of Review and Statement of Reasons Appendix 4 (Pages 73 86).
- 21. The applicant has also submitted the drawings listed below (available for inspection within the Planning Division of the Environment Department prior to the meeting and for reference at the meeting) and these are attached as Appendix 5 (Pages 87 94).
  - (a) Review Document A05 Elevations;
  - (b) Review Document A06 First Floor Plan;
  - (c) Review Document A07 Section;
  - (d) Review Document A08 Section;
  - (e) Review Document A09 Elevation:
  - (f) Refused Location Plan;
  - (g) Refused Elevations; and
  - (h) Refused Proposed Floor Plans;
- **22.** The Local Review Body is advised that initial consultation responses and representations received if any, relating to the application will be listed in the planning officer's Report of Handling.
- **23.** All the documents referred to in this report can be viewed online on the Council's website at <a href="https://www.eastrenfrewshire.gov.uk">www.eastrenfrewshire.gov.uk</a>.

#### **RECOMMENDATIONS**


- 24. The Local Review Body is asked to:-
  - (a) consider whether it has sufficient information to allow it to proceed to determine the review without further procedure and, if so, that:-
    - it proceeds to determine whether the decisions taken in respect of the application under review should be upheld, reversed or varied;
       and
    - (ii) in the event that the decision is reversed or varied, the reasons and the detailed conditions to be attached to the decision letter are agreed.
  - (b) In the event that further procedure is required to allow it to determine the review, consider:-
    - what further information is required, which parties are to be asked to provide the information and the date by which this is to be provided; and/or;
    - (ii) what procedure or combination of procedures are to be followed in determining the review.

Report Author: Paul O'Neil


Director - Caroline Innes, Deputy Chief Executive

Paul O'Neil, Committee Services Officer e-mail: paul.o'neil@eastrenfrewshire.gov.uk Tel: 0141 577 3011

Date:- November 2019



# APPLICATION FOR PLANNING PERMISSION





2 Spiersbridge Way Thornliebank G46 8NG Tel: 0141 577 3001 Email: planning@eastrenfrewshire.gov.uk

Applications cannot be validated until all the necessary documentation has been submitted and the required fee has been paid.

Thank you for completing this application form:

ONLINE REFERENCE

100171599-001

The online reference is the unique reference for your online form only. The Planning Authority will allocate an Application Number when your form is validated. Please quote this reference if you need to contact the planning Authority about this application.

|   | ż  |
|---|----|
| Type of Application   | 10 |
| What is this application for? Please select one of the following: *   |    |
| Application for planning permission (including changes of use and surface mineral working).   |    |
| Application for planning permission in principle.   |    |
| Further application, (including renewal of planning permission, modification, variation or removal of a planning condition etc)   |    |
| Application for Approval of Matters specified in conditions.  |    |
| Description of Proposal   |    |
| Please describe the proposal including any change of use: * (Max 500 characters)  |    |
| Form new dormer at first floor for shower room and connect two small existing dormers to side and rear to form one bedroom at first floor.  |    |
| Is this a temporary permission? * ☐ Yes ☒ No  |    |
| If a change of use is to be included in the proposal has it already taken place?  (Answer 'No' if there is no change of use.) *   |    |
| Has the work already been started and/or completed? *   |    |
| No ☐ Yes – Started ☐ Yes - Completed  |    |
| Applicant or Agent Details  |    |
| Are you an applicant or an agent? * (An agent is an architect, consultant or someone else acting on behalf of the applicant in connection with this application)  Applicant Applicant Applicant |    |
| on behalf of the applicant in connection with this application) 니 Applicant 凶Agent  |    |

| Agent Details                                 |  |                          |                                    |  |  |  |
|---|--|--------------------------|------------------------------------|--|--|--|
| Please enter Agent details                    |  |                          |                                    |  |  |  |
| Company/Organisation: Keith Edwards Architect |  |                          |                                    |  |  |  |
| Ref. Number:                                  |  | You must enter a Bu      | uilding Name or Number, or both: * |  |  |  |
| First Name: *                                 | Keith  | Building Name:           | 0/2                                |  |  |  |
| Last Name: *                                  | Edwards  | Building Number:         | 2                                  |  |  |  |
| Telephone Number: *                           | 01413410694  | Address 1<br>(Street): * | Caledon Street                     |  |  |  |
| Extension Number:                             |  | Address 2:               |                                    |  |  |  |
| Mobile Number:                                |  | Town/City: *             | Glasgow                            |  |  |  |
| Fax Number:                                   |  | Country: *               | Scotland                           |  |  |  |
|   |  | Postcode: *              | G12 9DX                            |  |  |  |
| Email Address: *                              | keith@ke-architect.com   |                          |                                    |  |  |  |
|   | Is the applicant an individual or an organisation/corporate entity? *  Individual  Organisation/Corporate entity |                          |                                    |  |  |  |
| Applicant Det                                 | ails   |                          |                                    |  |  |  |
| Please enter Applicant de                     | etails   |                          |                                    |  |  |  |
| Title:  | Mr   | You must enter a Bu      | uilding Name or Number, or both: * |  |  |  |
| Other Title:                                  |  | Building Name:           |                                    |  |  |  |
| First Name: *                                 | Scott  | Building Number:         | 51                                 |  |  |  |
| Last Name: *                                  | Macleod  | Address 1<br>(Street): * | Netherhill Avenue                  |  |  |  |
| Company/Organisation                          |  | Address 2:               |                                    |  |  |  |
| Telephone Number: *                           |  | Town/City: *             | Glasgow                            |  |  |  |
| Extension Number:                             |  | Country: *               | Scotland                           |  |  |  |
| Mobile Number:                                |  | Postcode: *              | G44 3XF                            |  |  |  |
| Fax Number:                                   |  |                          |                                    |  |  |  |
| Email Address: *                              |  |                          |                                    |  |  |  |

| Site Address  | Details                       |                 |          |        |            |
|---|-------------------------------|-----------------|----------|--------|------------|
| Planning Authority:   | East Renfrewshire C           | ouncil          |          |        |            |
| Full postal address of the site (including postcode where available):   |                               |                 |          |        |            |
| Address 1:  | 51 NETHERHILL AV              | 'ENUE           |          |        |            |
| Address 2:  | NETHERLEE                     |                 |          |        |            |
| Address 3:  |                               |                 |          |        |            |
| Address 4:  |                               |                 |          |        |            |
| Address 5:  |                               |                 |          |        |            |
| Town/City/Settlement:   | GLASGOW                       |                 |          |        |            |
| Post Code:  | G44 3XF                       |                 |          |        |            |
| Please identify/describe  | the location of the site or   | sites           |          |        |            |
|   | 050445                        |                 | I        | 050445 |            |
| Northing  | 658445                        |                 | Easting  | 258115 |            |
| Pre-Applicat  | ion Discussior                | า               |          |        |            |
| Have you discussed you  | ur proposal with the planning | ng authority? * |          |        | ☐ Yes ☒ No |
| Site Area   |                               |                 |          |        |            |
| Please state the site are   | ea:                           | 477.00          |          |        |            |
| Please state the measurement type used: Hectares (ha) Square Metres (sq.m)  |                               |                 |          |        |            |
| Existing Use  |                               |                 |          |        |            |
| Please describe the cur   | rent or most recent use: *    | (Max 500 cha    | racters) |        |            |
| House   |                               |                 |          |        |            |
|   |                               |                 |          |        |            |
| Access and  | Parking                       |                 |          |        |            |
| Are you proposing a new altered vehicle access to or from a public road? *   Yes  No  If Yes please describe and show on your drawings the position of any existing. Altered or new access points, highlighting the changes you propose to make. You should also show existing footpaths and note if there will be any impact on these. |                               |                 |          |        |            |
| you propose to make. You should also show outsing ree-paths and note in those will be any impact on these.  |                               |                 |          |        |            |

| Are you proposing any change to public paths, public rights of way or affecting any public right of acces   |                                     |
|---|-------------------------------------|
| If Yes please show on your drawings the position of any affected areas highlighting the changes you pr arrangements for continuing or alternative public access.  | opose to make, including            |
| How many vehicle parking spaces (garaging and open parking) currently exist on the application Site?  | 3                                   |
| How many vehicle parking spaces (garaging and open parking) do you propose on the site (i.e. the Total of existing and any new spaces or a reduced number of spaces)? *                                     | 3                                   |
| Please show on your drawings the position of existing and proposed parking spaces and identify if thes types of vehicles (e.g. parking for disabled people, coaches, HGV vehicles, cycles spaces).          | e are for the use of particular     |
| Water Supply and Drainage Arrangements  |                                     |
| Will your proposal require new or altered water supply or drainage arrangements? *  | ☐ Yes ☒ No                          |
| Do your proposals make provision for sustainable drainage of surface water?? * (e.g. SUDS arrangements) *   | Yes X No                            |
| Note:-  |                                     |
| Please include details of SUDS arrangements on your plans   |                                     |
| Selecting 'No' to the above question means that you could be in breach of Environmental legislation.  |                                     |
| Are you proposing to connect to the public water supply network? *  |                                     |
| No, using a private water supply  |                                     |
| No connection required  |                                     |
| If No, using a private water supply, please show on plans the supply and all works needed to provide it   | (on or off site).                   |
| Assessment of Flood Risk  |                                     |
| Is the site within an area of known risk of flooding? *   | Yes 🗵 No 🗌 Don't Know               |
| If the site is within an area of known risk of flooding you may need to submit a Flood Risk Assessment determined. You may wish to contact your Planning Authority or SEPA for advice on what information r |                                     |
| Do you think your proposal may increase the flood risk elsewhere? *   | Yes 🗵 No 🗌 Don't Know               |
| Trees   |                                     |
| Are there any trees on or adjacent to the application site? *   | ☐ Yes ☒ No                          |
| If Yes, please mark on your drawings any trees, known protected trees and their canopy spread close tany are to be cut back or felled.  | o the proposal site and indicate if |
| Waste Storage and Collection  |                                     |
| Do the plans incorporate areas to store and aid the collection of waste (including recycling)? *  | ☐ Yes ☒ No                          |

| If Yes or No, please provide further details: * (Max 500 characters)   |                                     |
|--|-------------------------------------|
| The clients will use the existing waste bins for the property  |                                     |
|  |                                     |
| Residential Units Including Conversion   |                                     |
| Does your proposal include new or additional houses and/or flats? *  | ☐ Yes ☒ No                          |
| All Types of Non Housing Development – Proposed  | New Floorspace                      |
| Does your proposal alter or create non-residential floorspace? *   | ☐ Yes ☒ No                          |
| Schedule 3 Development   |                                     |
| Does the proposal involve a form of development listed in Schedule 3 of the Town and Country Planning (Development Management Procedure (Scotland) Regulations 2013 *  | ☐ Yes ☒ No ☐ Don't Know             |
| If yes, your proposal will additionally have to be advertised in a newspaper circulating in the area o authority will do this on your behalf but will charge you a fee. Please check the planning authority's fee and add this to your planning fee. |                                     |
| If you are unsure whether your proposal involves a form of development listed in Schedule 3, pleas notes before contacting your planning authority.  | se check the Help Text and Guidance |
| Planning Service Employee/Elected Member Interest  | :                                   |
| Is the applicant, or the applicant's spouse/partner, either a member of staff within the planning servelected member of the planning authority? *  | vice or an Yes 🛛 No                 |
| Certificates and Notices   |                                     |
| CERTIFICATE AND NOTICE UNDER REGULATION 15 – TOWN AND COUNTRY PLANNING (D PROCEDURE) (SCOTLAND) REGULATION 2013  | EVELOPMENT MANAGEMENT               |
| One Certificate must be completed and submitted along with the application form. This is most usu Certificate B, Certificate C or Certificate E.   | ually Certificate A, Form 1,        |
| Are you/the applicant the sole owner of ALL the land? *  | ⊠ Yes □ No                          |
| Is any of the land part of an agricultural holding? *  | ☐ Yes ☒ No                          |
| Certificate Required   |                                     |
| The following Land Ownership Certificate is required to complete this section of the proposal:   |                                     |
| Certificate A  |                                     |


# **Land Ownership Certificate**

| Certificate and Notice under Regulation 15 of the Town and Country Planning (Development Management Procedure) (Scotland) Regulations 2013   |  |  |  |  |  |
|--|--|--|--|--|--|
| Certificate A  |  |  |  |  |  |
| I hereby certify that –  |  |  |  |  |  |
| (1) - No person other than myself/the applicant was an owner (Any person who, in respect of any part of the land, is the owner or is the lessee under a lease thereof of which not less than 7 years remain unexpired.) of any part of the land to which the application relates at the beginning of the period of 21 days ending with the date of the accompanying application.   |  |  |  |  |  |
| (2) - None of the lar  | nd to which the application relates constitutes or forms part of an agricultural holding   |  |  |  |  |
| Signed:  | Keith Edwards  |  |  |  |  |
| On behalf of:  | Mr Scott Macleod   |  |  |  |  |
| Date:  | 26/06/2019   |  |  |  |  |
|  | ☑ Please tick here to certify this Certificate. *  |  |  |  |  |
| Checklist -  | - Application for Planning Permission  |  |  |  |  |
| Town and Country   | Planning (Scotland) Act 1997   |  |  |  |  |
| The Town and Cou   | ntry Planning (Development Management Procedure) (Scotland) Regulations 2013   |  |  |  |  |
| in support of your a   | noments to complete the following checklist in order to ensure that you have provided all the necessary information pplication. Failure to submit sufficient information with your application may result in your application being deemed g authority will not start processing your application until it is valid. |  |  |  |  |
| that effect? *   | application where there is a variation of conditions attached to a previous consent, have you provided a statement to  |  |  |  |  |
| Yes No No Not applicable to this application  b) If this is an application for planning permission or planning permission in principal where there is a crown interest in the land, have   |  |  |  |  |  |
| you provided a statement to that effect? *  \[ \sum \text{Yes} \sum \text{No} \sum \text{Not applicable to this application} \]  |  |  |  |  |  |
| c) If this is an application for planning permission, planning permission in principle or a further application and the application is for development belonging to the categories of national or major development (other than one under Section 42 of the planning Act), have you provided a Pre-Application Consultation Report? *  Yes No Not applicable to this application   |  |  |  |  |  |
|  | a Not applicable to tills application  |  |  |  |  |
| Town and Country   | Planning (Scotland) Act 1997   |  |  |  |  |
| The Town and Country Planning (Development Management Procedure) (Scotland) Regulations 2013   |  |  |  |  |  |
| d) If this is an application for planning permission and the application relates to development belonging to the categories of national or major developments and you do not benefit from exemption under Regulation 13 of The Town and Country Planning (Development Management Procedure) (Scotland) Regulations 2013, have you provided a Design and Access Statement? *  Yes No X Not applicable to this application |  |  |  |  |  |
| to regulation 13. (2)<br>Statement? *  | cation for planning permission and relates to development belonging to the category of local developments (subject and (3) of the Development Management Procedure (Scotland) Regulations 2013) have you provided a Design   |  |  |  |  |
| ∐ Yes ∐ No 🏖   | ☑ Not applicable to this application   |  |  |  |  |
| f) If your application relates to installation of an antenna to be employed in an electronic communication network, have you provided an ICNIRP Declaration? *  Yes \sum No \oxedex Not applicable to this application   |  |  |  |  |  |
|  |  |  |  |  |  |

| g) If this is an application for planning permission, planning permission in principle, an application for approval of matters specified in conditions or an application for mineral development, have you provided any other plans or drawings as necessary: |   |                            |                          |                            |
|---|---|----------------------------|--------------------------|----------------------------|
| Site Layout Plan or Block   | k plan.   |                            |                          |                            |
| ⊠ Elevations.   |   |                            |                          |                            |
| X Floor plans.  |   |                            |                          |                            |
| ▼ Cross sections.   |   |                            |                          |                            |
| Roof plan.  |   |                            |                          |                            |
| Master Plan/Framework   | Plan.   |                            |                          |                            |
| Landscape plan.   |   |                            |                          |                            |
| Photographs and/or pho  | tomontages.   |                            |                          |                            |
| U Other.  |   |                            |                          |                            |
| If Other, please specify: * (M  | ax 500 characters)  |                            |                          |                            |
|   |   |                            |                          |                            |
|   |   |                            |                          |                            |
|   |   |                            |                          |                            |
|   |   |                            |                          |                            |
| Provide copies of the followin  | g documents if applicable:  |                            |                          |                            |
| A copy of an Environmental S  | Statement. *  |                            |                          | Yes X N/A                  |
| A Design Statement or Desig   | n and Access Statement. *   |                            |                          | X Yes N/A                  |
| A Flood Risk Assessment. *  |   |                            |                          | Yes N/A                    |
| A Drainage Impact Assessme  | ent (including proposals for Sus                                      | stainable Drainage Systems | s). *                    | Yes N/A                    |
| Drainage/SUDS layout. *   |   |                            |                          | Yes N/A                    |
| A Transport Assessment or T   |   |                            |                          | ☐ Yes ☒ N/A                |
| Contaminated Land Assessm   | ient. *   |                            |                          | Yes N/A                    |
| Habitat Survey. *   |   |                            |                          | ☐ Yes ☒ N/A<br>☐ Yes ☒ N/A |
| A Processing Agreement. *   |   |                            |                          | ☐ Yes   ☐ N/A              |
| Other Statements (please spe  | ecify). (Max 500 characters)  |                            |                          |                            |
|   |   |                            |                          |                            |
|   |   |                            |                          |                            |
|   |   |                            |                          |                            |
|   |   |                            |                          |                            |
| Declare – For A   | pplication to Pla   | nning Authorit             | у                        |                            |
| •   | hat this is an application to the<br>al information are provided as a |                            | ibed in this form. The a | accompanying               |
| Declaration Name:   | Mr Keith Edwards  |                            |                          |                            |
| Declaration Date:   | 26/06/2019  |                            |                          |                            |
| Payment Details   | <br>S   |                            |                          |                            |
|   |   |                            |                          |                            |
|   |   |                            |                          |                            |
|   |   |                            |                          | Created: 26/06/2019 20:52  |



# **REPORT OF HANDLING**



# REPORT OF HANDLING

Reference: 2019/0404/TP Date Registered: 27th June 2019

Application Type: Full Planning Permission This application is a Local Development

Ward: 4 -Clarkston, Netherlee And Williamwood

Co-ordinates: 258115/:658445

Applicant/Agent: Applicant: Agent:

Mr Scott Macleod Keith Edwards

51 Netherhill Avenue 0/2

Glasgow 2 Caledon Street

Scotland Glasgow G44 3XF Scotland G12 9DX

Proposal: Installation of dormer window at side; enlargement and linking of existing

side and rear dormer windows

Location: 51 Netherhill Avenue

Netherlee

East Renfrewshire

G44 3XF

**CONSULTATIONS/COMMENTS:** None.

PUBLICITY: None.

SITE NOTICES: None.

**SITE HISTORY:** None.

**REPRESENTATIONS:** No representations have been received.

**DEVELOPMENT PLAN & GOVERNMENT GUIDANCE:** See Appendix 1

**SUPPORTING REPORTS:** No reports have been submitted for consideration as part of this

application.

# ASSESSMENT:

The site comprises a detached one and a half storey property that is situated within an established residential area surrounded by similar detached and semi-detached house types. The property has previously been extended into the roof space and to the rear and side.

The proposal is for the installation of a flat roofed dormer window on the side elevation of the property to accommodate a bathroom and the enlargement and integration of an existing side and rear dormer window to provide a bedroom. The dormer window on the side elevation will have a width of approximately 3m and the enlarged dormer window will have a width of approximately 4m at the side extending over and around the roof hip to 5m at the rear. The proposed external materials are to match the existing.

The proposal requires to be assessed with regard to Policies D1 and D14 of the adopted East Renfrewshire Local Development Plan.

Policy D1 and D14 require that all development should not result in a significant loss of character or amenity to the surrounding area; the proposal should be of a size, scale and massing in keeping with the buildings in the locality and should respect local architecture, building form, design and materials; dormer windows should not dominate the existing roof, nor rise above or break the existing ridge line or hip of the roof. The amenity of neighbouring properties should not be adversely affected.

The integration of the side and rear dormer windows would significantly change the profile and design of the property to the detriment of the character and visual amenity of the surrounding area. The dormer windows breach the roof hips resulting in a dominant feature that is disproportionate to the house and the residential area. While it is noted that there are similar examples of development in the area however these examples predate the adopted East Renfrewshire Local Development Plan and their limited frequency is not considered to define the built character of the area.

The adopted Supplementary Planning Guidance: Householder Design Guide (SPG) is also of relevance. The SPG states that dormer windows should be;

- Wholly contained within the roof slope and set below the roof ridge and off the side ridge/hip;
- Be aligned vertically with windows and doors below;
- Not built up from wallhead and be well set back from the eaves.
- Be positioned centrally within a hipped roof.

The proposed development by combination of scale, massing and siting on the house conflicts significantly with the criteria set out above and in essence it actually goes beyond what could be considered as a dormer window addition. The result is an incongruous addition that will have a dominant and detrimental impact on the appearance of the original house. Furthermore the proposal is out of keeping with the predominant built form of the area and would significantly detract from its visual integrity due to its excessive and sting massing and design.

In conclusion, the proposed dormer windows are considered to over dominate and detract from the character and appearance of the property and the surrounding area. It is therefore contrary to Policies D1 and D14 of the adopted East Renfrewshire Local Development Plan and to the terms of the SPG. There are no material considerations that outweigh the terms of these policies. It is therefore recommended that the application is refused.

**RECOMMENDATION:** Refuse

PLANNING OBLIGATIONS: None.

Reason: The proposal is contrary to Policy D1 of the adopted East Renfrewshire Local Development Plan as the proposal would be a dominant and incongruous addition to the property by way of its form, massing and design features to the detriment of the character and amenity of the area.

Reason: The proposal is contrary to Policy D14 of the adopted East Renfrewshire Local Development Plan and the Supplementary Planning Guidance - Householder

Design Guide as the dormer windows due to their size, scale and design would breach the roof hips which would have a dominant and detrimental impact on the appearance of the original house.

ADDITIONAL NOTES: None.

ADDED VALUE: None.

### **BACKGROUND PAPERS:**

Further information on background papers can be obtained from Ms Fiona Morrison on 0141 577 3895.

Ref. No.: 2019/0404/TP

(FIMO)

DATE: 11th September 2019

**DIRECTOR OF ENVIRONMENT** 

Reference: 2019/0404/TP - Appendix 1

# **DEVELOPMENT PLAN:**

# **Strategic Development Plan**

This proposal raises no strategic issues in terms of the Glasgow and the Clyde Valley Strategic Development Plan and therefore the East Renfrewshire Local Plan is the relevant policy document

# Adopted East Renfrewshire Local Development Plan

Policy D1

Detailed Guidance for all Development

Proposals for development should be well designed, sympathetic to the local area and demonstrate that the following criteria have been considered, and, where appropriate, met. In some cases, where the criteria have not been met, a written justification will be required to assist with assessment.

- 1. The development should not result in a significant loss of character or amenity to the surrounding area;
- The proposal should be of a size, scale, massing and density that is in keeping with the buildings in the locality and should respect local architecture, building form, design, and materials;
- 3. The amenity of neighbouring properties should not be adversely affected by unreasonably restricting their sunlight or privacy. Additional guidance on this issue is available in the Daylight and Sunlight Design Guide Supplementary Planning Guidance;
- 4. The development should not impact adversely on landscape character or the green

- network, involve a significant loss of trees or other important landscape, greenspace or biodiversity features;
- 5. Developments should incorporate green infrastructure including access, landscaping, greenspace, water management and Sustainable Urban Drainage Systems at the outset of the design process. Where appropriate, new tree or shrub planting should be incorporated using native species. The physical area of any development covered by impermeable surfaces should be kept to a minimum to assist with flood risk management. Further guidance is contained within the Green Network and Environmental Management Supplementary Planning Guidance;
- 6. Development should create safe and secure environments that reduce the scope for anti-social behaviour and fear of crime;
- 7. Developments must be designed to meet disability needs and include provision for disabled access within public areas;
- 8. The Council will not accept 'backland' development, that is, development without a road frontage;
- Parking and access requirements of the Council should be met in all development and appropriate mitigation measures should be introduced to minimise the impact of new development. Development should take account of the principles set out in 'Designing Streets';
- 10. Development should minimise the extent of light pollution caused by street and communal lighting and any floodlighting associated with the development;
- 11. Developments should include provision for the recycling, storage, collection and composting of waste materials;
- 12. Where possible, all waste material arising from construction of the development should be retained on-site for use as part of the new development;
- 13. Where applicable, new development should take into account the legacy of former mining activity;
- 14. Development should enhance the opportunity for and access to sustainable transportation, including provision for bus infrastructure, and particularly walking and cycle opportunities including cycle parking and provision of facilities such as showers/lockers, all where appropriate. The Council will not support development on railways solums or other development that would remove opportunities to enhance pedestrian and cycle access unless mitigation measures have been demonstrated;
- 15. The Council requires the submission of a design statement for national and major developments. Design statements must also be submitted in cases where a local development relates to a site within a conservation area or Category A listed building in line with Planning Advice Note 68: Design Statements.
- 16. Where applicable, developers should explore opportunities for the provision of digital infrastructure to new homes and business premises as an integral part of development.

# Policy D14

Extensions to Existing Buildings and Erection of Outbuildings and Garages Any extensions must complement the existing character of the property, particularly in terms of style, form and materials.

The size, scale and height of any development must be appropriate to the existing building.

67

In most circumstances, pitched roofs utilising slates or tiles to match the existing house will be the appropriate roof type. Alternatives, such as flat roofs or green roofs, will be considered on a site specific basis.

Side extensions should not create an unbroken or terraced appearance.

The development should avoid over-development of the site by major loss of existing garden space.

Dormer windows should not in general dominate the existing roof, nor rise above or break the existing ridgeline or hip of the roof, and should be finished in materials to match existing roof finishes.

The above are broad requirements and these are further defined in the Householder Design Guide Supplementary Planning Guidance.

**GOVERNMENT GUIDANCE: None** 

Finalised 11/09/2019. AC.



# DECISION NOTICE AND REASONS FOR REFUSAL



# TOWN AND COUNTRY PLANNING (SCOTLAND) ACT 1997 (AS AMENDED BY THE PLANNING ETC (SCOTLAND) ACT 2006) TOWN AND COUNTRY PLANNING (DEVELOPMENT MANAGEMENT PROCEDURE) (SCOTLAND) REGULATIONS 2013

# REFUSAL OF PLANNING PERMISSION

Ref. No. 2019/0404/TP

Applicant: Agent:

Mr Scott Macleod Keith Edwards
51 Netherhill Avenue 0/2

Glasgow 2 Caledon Street

Scotland Glasgow G44 3XF Scotland

G12 9DX

With reference to your application which was registered on 27th June 2019 for planning permission under the abovementioned Act and Regulations for the following development, viz:-

Installation of dormer window at side; enlargement and linking of existing side and rear dormer windows

# at: 51 Netherhill Avenue Netherlee East Renfrewshire G44 3XF

the Council in exercise of their powers under the abovementioned Act and Regulations hereby refuse planning permission for the said development.

# The reason(s) for the Council's decision are:-

- The proposal is contrary to Policy D1 of the adopted East Renfrewshire Local Development Plan as the proposal would be a dominant and incongruous addition to the property by way of its form, massing and design features to the detriment of the character and amenity of the area.
- 2. The proposal is contrary to Policy D14 of the adopted East Renfrewshire Local Development Plan and the Supplementary Planning Guidance Householder Design Guide as the dormer windows due to their size, scale and location would breach the roof hips which would have a dominant and detrimental impact on the appearance of the original house.

Dated 11th September 2019



Director of Environment
East Renfrewshire Council
2 Spiersbridge Way,
Spiersbridge Business Park,
Thornliebank,
G46 8NG

Tel. No. 0141 577 3001

The following drawings/plans have been refused

| Plan Description     | Drawing Number | Drawing Version | Date on Plan |
|----------------------|----------------|-----------------|--------------|
| Location Plan        | A1371.19.01    |                 |              |
| Proposed floor plans | A1371.1906     |                 |              |
| Elevations Proposed  | A1371.19.09    |                 |              |

# GUIDANCE NOTE FOR REFUSAL OF LOCAL DEVELOPMENTS DETERMINED UNDER DELEGATED POWERS

# REVIEW BY EAST RENFREWSHIRE COUNCIL'S LOCAL REVIEW BODY

- 1. If the applicant is aggrieved by a decision to refuse permission (or by an approval subject to conditions), the applicant may require the planning authority to review the case under section 43A of the Town and Country Planning (Scotland) Act 1997 within three months from the date of this notice. A Notice of Review can be submitted online at <a href="www.eplanning.scotland.gov.uk">www.eplanning.scotland.gov.uk</a>. Please note that beyond the content of the appeal or review forms, <a href="you cannot normally raise new matters">you cannot normally raise new matters</a> in support of an appeal or review, unless you can demonstrate that the matter could not have been raised before, or that its not being raised before is a consequence of exceptional circumstances. Following submission of the notice, you will receive an acknowledgement letter informing you of the date of the Local Review Body meeting or whether further information is required.
- 2. If permission to develop land is refused or granted subject to conditions and the owner of the land claims that the land has become incapable of reasonably beneficial use in its existing state and cannot be rendered capable of reasonably beneficial use by the carrying out of any development which has been or would be permitted, the owner of the land may serve on the planning authority a purchase notice requiring the purchase of the owner of the land's interest in the land in accordance with Part 5 of the Town and Country Planning (Scotland) Act 1997.

## CONTACT DETAILS

East Renfrewshire Council Development Management Service 2 Spiersbridge Way, Spiersbridge Business Park, Thornliebank, G46 8NG

General Inquiry lines 0141 577 3895 or 0141 577 3878 Email planning@eastrenfrewshire.gov.uk

**APPENDIX 4** 

# NOTICE OF REVIEW AND STATEMENT OF REASONS





2 Spiersbridge Way Thornliebank G46 8NG Tel: 0141 577 3001 Email: planning@eastrenfrewshire.gov.uk

Applications cannot be validated until all the necessary documentation has been submitted and the required fee has been paid.

Thank you for completing this application form:

ONLINE REFERENCE

100201105-001

The online reference is the unique reference for your online form only. The Planning Authority will allocate an Application Number when your form is validated. Please quote this reference if you need to contact the planning Authority about this application.

## **Applicant or Agent Details** Are you an applicant or an agent? \* (An agent is an architect, consultant or someone else acting □ Applicant ☒ Agent on behalf of the applicant in connection with this application) **Agent Details** Please enter Agent details Keith Edwards Architect Company/Organisation: Ref. Number: You must enter a Building Name or Number, or both: \* 0/2 Keith First Name: \* **Building Name:** 2 Edwards Last Name: \* Building Number: Address 1 Caledon Street 01413410694 Telephone Number: \* (Street): \* **Extension Number:** Address 2: Glasgow Town/City: \* Mobile Number: Scotland Fax Number: Country: \* G12 9DX Postcode: \* keith@ke-architect.com Email Address: \* Is the applicant an individual or an organisation/corporate entity? \* Individual ☐ Organisation/Corporate entity

| Applicant De   | etails                                      |                          |                                    |  |  |  |
|--|---|--------------------------|------------------------------------|--|--|--|
| Please enter Applicant details                             |   |                          |                                    |  |  |  |
| Title:   | Mr  | You must enter a Bu      | uilding Name or Number, or both: * |  |  |  |
| Other Title:   |   | Building Name:           |                                    |  |  |  |
| First Name: *  | Scott                                       | Building Number:         | 51                                 |  |  |  |
| Last Name: *   | Mcleod                                      | Address 1<br>(Street): * | Netherhill Avenue                  |  |  |  |
| Company/Organisation                                       |   | Address 2:               |                                    |  |  |  |
| Telephone Number: *  |   | Town/City: *             | Glasgow                            |  |  |  |
| Extension Number:  |   | Country: *               | Scotland                           |  |  |  |
| Mobile Number:   |   | Postcode: *              | G44 3XF                            |  |  |  |
| Fax Number:  |   |                          |                                    |  |  |  |
| Email Address: *   |   |                          |                                    |  |  |  |
| Site Address   | Details                                     |                          |                                    |  |  |  |
| Planning Authority:  | East Renfrewshire Council                   |                          |                                    |  |  |  |
| Full postal address of th                                  | ne site (including postcode where available | ):                       |                                    |  |  |  |
| Address 1:   | 51 NETHERHILL AVENUE                        |                          |                                    |  |  |  |
| Address 2:   | NETHERLEE                                   |                          |                                    |  |  |  |
| Address 3:   |   |                          |                                    |  |  |  |
| Address 4:   |   |                          |                                    |  |  |  |
| Address 5:   |   |                          |                                    |  |  |  |
| Town/City/Settlement:                                      | GLASGOW                                     |                          |                                    |  |  |  |
| Post Code:   | G44 3XF                                     |                          |                                    |  |  |  |
| Please identify/describe the location of the site or sites |   |                          |                                    |  |  |  |
|  |   |                          |                                    |  |  |  |
|  |   |                          |                                    |  |  |  |
| Northing   | 658445                                      | Easting                  | 258115                             |  |  |  |

|   | _ |
|---|---|
| Description of Proposal   |   |
| Please provide a description of your proposal to which your review relates. The description should be the same as given in the application form, or as amended with the agreement of the planning authority: * (Max 500 characters)   |   |
| Installation of dormer window at side; enlargement and linking of existing side and rear dormer windows   |   |
| Type of Application   |   |
| What type of application did you submit to the planning authority? *  |   |
| Application for planning permission (including householder application but excluding application to work minerals).  Application for planning permission in principle.  Further application.  Application for approval of matters specified in conditions.  |   |
| What does your review relate to? *  |   |
| Refusal Notice.  Grant of permission with Conditions imposed.  No decision reached within the prescribed period (two months after validation date or any agreed extension) – deemed refusal.  |   |
| Statement of reasons for seeking review   | - |
| You must state in full, why you are a seeking a review of the planning authority's decision (or failure to make a decision). Your statement must set out all matters you consider require to be taken into account in determining your review. If necessary this can be provided as a separate document in the 'Supporting Documents' section: * (Max 500 characters)   |   |
| Note: you are unlikely to have a further opportunity to add to your statement of appeal at a later date, so it is essential that you produce all of the information you want the decision-maker to take into account.   |   |
| You should not however raise any new matter which was not before the planning authority at the time it decided your application (or at the time expiry of the period of determination), unless you can demonstrate that the new matter could not have been raised before that time or that it not being raised before that time is a consequence of exceptional circumstances.  |   |
| There are several similar situations in the local area where loft conversion/extensions have been constructed connecting the side and rear dormer of the roof which crosses over the hipped roof of original house design. This submission was based on the fact that that the neighbouring houses had similar dormer constructions which breached the hipped roof structure thereby changing the original shape of the roof although the hipped roof can be seen at the top and bottom of the proposed dormer. |   |
| Have you raised any matters which were not before the appointed officer at the time the Determination on your application was made? *   |   |
| If yes, you should explain in the box below, why you are raising the new matter, why it was not raised with the appointed officer before your application was determined and why you consider it should be considered in your review: * (Max 500 characters)  |   |
|   |   |


| Please provide a list of all supporting documents, materials and evidence which you wish to to rely on in support of your review. You can attach these documents electronically later in the   |                                 |   | d intend                           |  |  |  |
|--|---------------------------------|---|------------------------------------|--|--|--|
| Plans A05 ELEVATIONS, A06 FF PLAN, A07 SECTION, A08 SECTION,A09 ELEVATION REFUSAL, ERC03 PLANNING ACKNOWLEDGEMENT OF SUBMISSION, ERC07 DECI: APPEAL 8 PHOTOGRAPHS OF LOCAL EXTENSIONS SIMILAR TO PROPOSED.   |                                 |   | OF                                 |  |  |  |
| Application Details  |                                 |   |                                    |  |  |  |
| Please provide details of the application and decision.  |                                 |   |                                    |  |  |  |
| What is the application reference number? *  | 2019/0404/TP                    |   |                                    |  |  |  |
| What date was the application submitted to the planning authority? *   | 26/06/2019                      |   |                                    |  |  |  |
| What date was the decision issued by the planning authority? *   | 11/09/2019                      |   |                                    |  |  |  |
| Review Procedure   |                                 |   |                                    |  |  |  |
| The Local Review Body will decide on the procedure to be used to determine your review and may at any time during the review process require that further information or representations be made to enable them to determine the review. Further information may be required by one or a combination of procedures, such as: written submissions; the holding of one or more hearing sessions and/or inspecting the land which is the subject of the review case.  |                                 |   |                                    |  |  |  |
| Can this review continue to a conclusion, in your opinion, based on a review of the relevant i parties only, without any further procedures? For example, written submission, hearing sess X Yes No  |                                 | ourself and   | other                              |  |  |  |
|  |                                 |   |                                    |  |  |  |
| In the event that the Local Review Body appointed to consider your application decides to in   | spect the site, in your op      | inion:  |                                    |  |  |  |
| In the event that the Local Review Body appointed to consider your application decides to in<br>Can the site be clearly seen from a road or public land? *   | · _ ·                           | inion:<br>Yes 🔲 No  |                                    |  |  |  |
|  | X                               |   |                                    |  |  |  |
| Can the site be clearly seen from a road or public land? *   | X                               | Yes 🗌 No  |                                    |  |  |  |
| Can the site be clearly seen from a road or public land? *  Is it possible for the site to be accessed safely and without barriers to entry? *   |                                 | Yes ☐ No<br>Yes ⊠ No  | •                                  |  |  |  |
| Can the site be clearly seen from a road or public land? * Is it possible for the site to be accessed safely and without barriers to entry? *  Checklist – Application for Notice of Review  Please complete the following checklist to make sure you have provided all the necessary in   |                                 | Yes No<br>Yes No  | •                                  |  |  |  |
| Can the site be clearly seen from a road or public land? * Is it possible for the site to be accessed safely and without barriers to entry? *  Checklist — Application for Notice of Review  Please complete the following checklist to make sure you have provided all the necessary in to submit all this information may result in your appeal being deemed invalid.  | nformation in support of y      | Yes No<br>Yes No<br>your appeal.                                  | •                                  |  |  |  |
| Can the site be clearly seen from a road or public land? * Is it possible for the site to be accessed safely and without barriers to entry? *  Checklist – Application for Notice of Review  Please complete the following checklist to make sure you have provided all the necessary in to submit all this information may result in your appeal being deemed invalid.  Have you provided the name and address of the applicant?. *  Have you provided the date and reference number of the application which is the subject of the | nformation in support of y  Yes | Yes No Yes No your appeal.  | •                                  |  |  |  |
| Can the site be clearly seen from a road or public land? *  Is it possible for the site to be accessed safely and without barriers to entry? *  Checklist — Application for Notice of Review  Please complete the following checklist to make sure you have provided all the necessary in to submit all this information may result in your appeal being deemed invalid.  Have you provided the name and address of the applicant?. *  Have you provided the date and reference number of the application which is the subject of review? *  If you are the agent, acting on behalf of the applicant, have you provided details of your name and address and indicated whether any notice or correspondence required in connection with  | nformation in support of y  Yes | Yes No Yes No Yes No Your appeal. No No No                        | •                                  |  |  |  |
| Can the site be clearly seen from a road or public land? *  Is it possible for the site to be accessed safely and without barriers to entry? *  Checklist — Application for Notice of Review  Please complete the following checklist to make sure you have provided all the necessary into submit all this information may result in your appeal being deemed invalid.  Have you provided the name and address of the applicant?. *  Have you provided the date and reference number of the application which is the subject of review? *  If you are the agent, acting on behalf of the applicant, have you provided details of your name and address and indicated whether any notice or correspondence required in connection with review should be sent to you or the applicant? *  Have you provided a statement setting out your reasons for requiring a review and by what   | nformation in support of y  Yes | Yes No Yes No Yes No Yes No N | Failure<br>ider                    |  |  |  |
| Can the site be clearly seen from a road or public land? *  Is it possible for the site to be accessed safely and without barriers to entry? *  Checklist — Application for Notice of Review  Please complete the following checklist to make sure you have provided all the necessary into submit all this information may result in your appeal being deemed invalid.  Have you provided the name and address of the applicant?. *  Have you provided the date and reference number of the application which is the subject of treview? *  If you are the agent, acting on behalf of the applicant, have you provided details of your name and address and indicated whether any notice or correspondence required in connection with review should be sent to you or the applicant? *  Have you provided a statement setting out your reasons for requiring a review and by what procedure (or combination of procedures) you wish the review to be conducted? *  Note: You must state, in full, why you are seeking a review on your application. Your statemer require to be taken into account in determining your review. You may not have a further opport at a later date. It is therefore essential that you submit with your notice of review, all necessary.   | nformation in support of y  Yes | Yes No Yes No Yes No Yes No N | Failure<br>ider                    |  |  |  |
| Can the site be clearly seen from a road or public land? * Is it possible for the site to be accessed safely and without barriers to entry? *  Checklist — Application for Notice of Review  Please complete the following checklist to make sure you have provided all the necessary into submit all this information may result in your appeal being deemed invalid.  Have you provided the name and address of the applicant? *  Have you provided the date and reference number of the application which is the subject of the review? *  If you are the agent, acting on behalf of the applicant, have you provided details of your name and address and indicated whether any notice or correspondence required in connection with review should be sent to you or the applicant? *  Have you provided a statement setting out your reasons for requiring a review and by what procedure (or combination of procedures) you wish the review to be conducted? *  Note: You must state, in full, why you are seeking a review on your application. Your statemer require to be taken into account in determining your review. You may not have a further opput at a later date. It is therefore essential that you submit with your notice of review, all necessary on and wish the Local Review Body to consider as part of your review.  Please attach a copy of all documents, material and evidence which you intend to rely on  | nformation in support of y  Yes | Yes No Yes No Yes No Yes No N | Failure<br>ider<br>eview<br>u rely |  |  |  |

#### **Declare - Notice of Review**

I/We the applicant/agent certify that this is an application for review on the grounds stated.

Declaration Name: Mr Keith Edwards

Declaration Date: 08/11/2019



## Keith Edwards Architect

2 Caledon Street, Dowanhill, Glasgow...G12 9DX tel: 0141 341 0694 e-mail...keith@ke-architect.com

## PLANNING APPEAL...

Client Mr S & L Macleod

Premises 51 Netherhill Avenue, Glasgow

Date 08.10.19

## PROPOSAL...

The clients require additional facilities at first floor with the birth of their first child. There are no toilet provisions at first floor and the rear bedrooms are small and both have coomb ceilings starting 300m up from floor level.

This proposal will provide the required toilet facility to the upper floor along with one decent sized bedroom and nursery for their child. The existing house has pitched roof all round with dormers on three of these. This proposal connects the two small dormers to north and west into one which provide a good sized room and on the east side a new dormer for the proposed toilet facility.

This application was refused on the basis of the following points...

- 1. The proposal is contrary to Policy D1 of the adopted East Renfrewshire Local Development Plan as the proposal would be a dominant and incongruous addition to the property by way of its form, massing and design features to the detriment of the character and amenity of the area.
- 2. The proposal is contrary to Policy D14 of the adopted East Renfrewshire Local Development Plan and the Supplementary Planning Guidance Householder Design Guide as the dormer windows due to their size, scale and location would breach the roof hips which would have a dominant and detrimental impact on the appearance of the original house.

## APPEAL...

This appeal is to put forward a case against the above 2 points which in the local area has seen many similar examples of the type of loft extension being proposed under this application.

Both points relate to the fact that the roof hip on the rear roof would be breached. The proposal put forward was similar to many in the local area and in fact one on either side of the applicants house. This was noticed at the initial meeting and although not recent there were other properties in the local area which had the same alteration undertaken to their properties. These are listed at end of appeal letter along with a copy map of the area with properties outlined which are similar in proposal if not scale. Based on the fact that several extensions of the kind proposed were evident in the area it seemed that this was an acceptable alteration and the reason why the Planning Authority were not contacted prior to the detailed application. The position of the the planning Authority is to retain the character of the original house with all four hipped roofs and generally a centre dormer on the front roof. The statements above state that the size and scale of this proposal would have a dominant impact on the house character and amenity of the area. This area is one where there are many houses which have undergone some form of extension whether at ground or roof level which have altered the street appearance of the original houses. Those who have extended to the rear have been done over

the years and have had little effect on the areas character. Those that have been carried out as rear loft conversions have had little or no impact on the street frontages including those which have been carried round the corner to the sides. My clients are looking to extend their house with a view to the long term future in this area where they and their children will grow up.

The position of the alteration on the rear and side roof would not be immediately evident when seen from the road or footpath level as you pass through Netherhill Avenue and would only be evident if you took the time to stand and look at the roof extension. The proposal is similar to many of this type of house in the immediate area and would not be out of scale or character in its location or placement on the rear roof.

Attached to this letter are the actual detailed proposals along with a location plan indicating altered roofs similar to the design being put forward. Structurally the roof can be formed which is again evidenced by the number of similar projects in the area. Also enclosed are photographs of local house with this type of alteration.

I trust that with the attached proposal the appeal can be upheld to allow my client to progress with the alteration. This would of course allow for the shower room being approved on the east roof.

## Yours sincerely



Keith Edwards Architect



## Keith Edwards Architect

Caledon Street, Dowanhill, Glasgow...G12 9DX tel: 0141 341 0694 e-mail...keith@ke-architect.com

#### PLANNING REPORT...

Client Mr S & L Macleod

Premises 51 Netherhill Avenue, Glasgow

Date 18.06.19

#### PROPOSAL...

The clients require additional facilities at first floor with the birth of their first child. There are no toilet provisions at first floor and the rear bedrooms are small and both have coomb ceilings starting 300m up from floor level.

This proposal will provide the required toilet facility to the upper floor along with one decent sized bedroom and nursery for their child. The existing house has pitched roof all round with dormers on three of these. This proposal connect the two small dormers to north and west into one which provide a good sized room and on the east side a new dormer for the proposed toilet facility. The proposal is similar to many of this type of house in the immediate area and would not be out of scale or character in the its location.



## Environment Department Head of Operations : Andrew Corry

2 Spiersbridge Way, Spiersbridge Business Park, Thornliebank, G46 8NG Phone: 0141 577 3001 Fax: 0141 577 3781 DX: 501601 GIFFNOCK

Our Ref: 2019/0404/TP

Your Ref:

Date: 2nd July 2019

When calling Please ask for: Ms Fiona Morrison fiona.morrison2@eastrenfrewshire.gov.uk

Telephone No: 0141 577 3895

Keith Edwards
Keith Edwards Architect
0/2
2 Caledon Street
Glasgow
Scotland

Dear Sir/Madam,

G12 9DX

## Town and Country Planning (Scotland) Act 1997 Acknowledge Receipt of Application for Local Development

Ref No: 2019/0404/TP

Type: Full Planning Permission

Location: 51 Netherhill Avenue Netherlee East Renfrewshire G44 3XF

Proposal: Installation of dormer window at side; enlargement and linking of existing side

and rear dormer windows.

I acknowledge receipt of your application, which was registered on 27th June 2019. The reference number should be quoted in any subsequent enquiry or correspondence relating to your proposal. The case officer assigned to your application is Ms Fiona Morrison, who can be contacted direct on 0141 577 3895.

Under the terms of the Town and Country Planning (Development Management Procedure) (Scotland) Regulations 2008 the Council has two months to determine your application. If you have not received a decision within the two month period, you have the right to require the Council's Local Review Body to review the case.

Notice of Review must be made to the Local Review Body within three months from the expiry of the two months allowed for determination, on a form which can be obtained from the Council or from the Council's website <a href="https://www.eastrenfrewshire.gov.uk">www.eastrenfrewshire.gov.uk</a>.

If you require clarification please do not hesitate to contact Ms Fiona Morrison, who can be contacted direct on 0141 577 3895.

Yours faithfully

Ms Fiona Morrison Planning Officer



Please note that we have now adopted more electronic processes for dealing with planning applications.

If you submitted your planning application online via the national portal, then updated plans and additional information should be submitted via the portal as well.

If you submitted your application on paper, then note that the paper plans will now be disposed of once scanned, so if you need to update plans, you will need to submit new plans to us as there will no longer be paper plans to amend by hand.

You will also be aware that all decision notices contain a schedule of the plans (and the plan numbers) that were the subject of the decision. The online planning system displays online the plans that were the subject of the decision for four years. So please note that we will no longer be sending 'stamped' paper plans back to applicants/agents once the application has been decided, nor will we electronically 'stamp' plans for online display

Ways to pay:

Online: <u>www.eastrenfrewshire.gov.uk/doitonline</u>

Click on the Pay for Planning Applications and Planning Adverts link, then select the Planning Services link from the right hand side, select the service you wish to pay for and enter the following reference number 2019/0404/TP

By phone: Payment Contact Centre 0141 577 3008, Monday to Friday, 9am - 4.15pm.

by quoting the following reference number 2019/0404/TP

In person: Payment Contact Centre, Monday to Friday, 9am - 4.15pm,

with credit/debit card payments only between 1pm and 2pm at

Council Headquarters, Eastwood Park, Rouken Glen Road, Giffnock G46 6UG or Barrhead Offices, 211 Main Street, Barrhead G78 1SY by quoting

the following reference number 2019/0404/TP

## East Renfrewshire Council Town and Country Planning (Scotland) Act 1997

#### Fees Form Section 1 To be returned to Agent/Applicant on receipt of fee

Reference: 2019/0404/TP

Applicant: Mr Scott Macleod 51 Netherhill Avenue Glasgow G44 3XF

Keith Edwards 0/2 2 Caledon Street Glasgow

Agent:

G12 9DX

#### With reference to your application to the Planning Service

In respect of Installation of dormer window at side; enlargement and linking of existing side and rear dormer windows

Situated at 51 Netherhill Avenue Netherlee East Renfrewshire G44 3XF

In terms of the Town and Country Planning (Fees for Applications and Deemed Applications) (Scotland) Regulations 1997


Fee received £ 202 Date: 26th June 2019

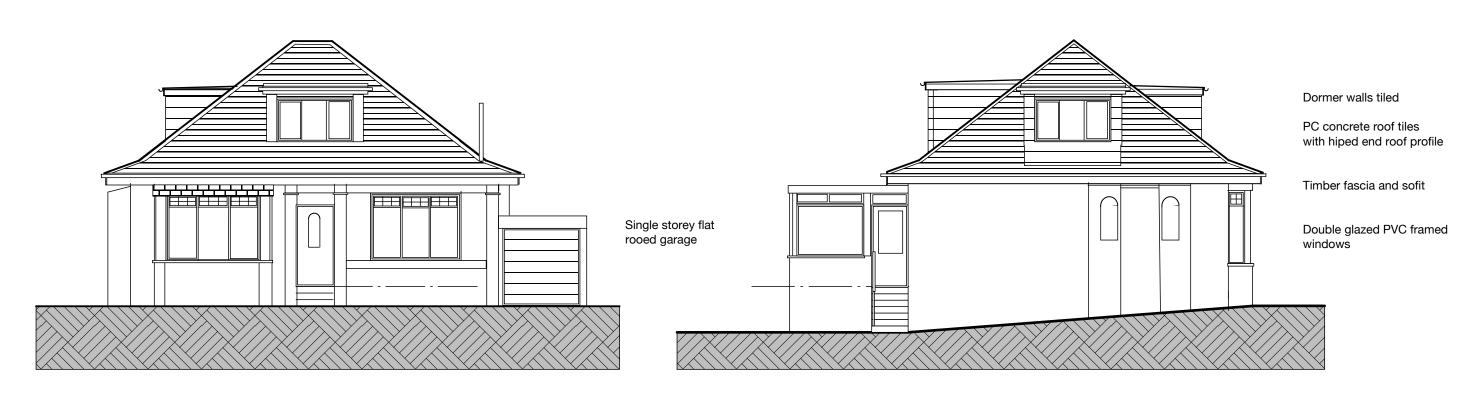
Purpose of fee - Payment



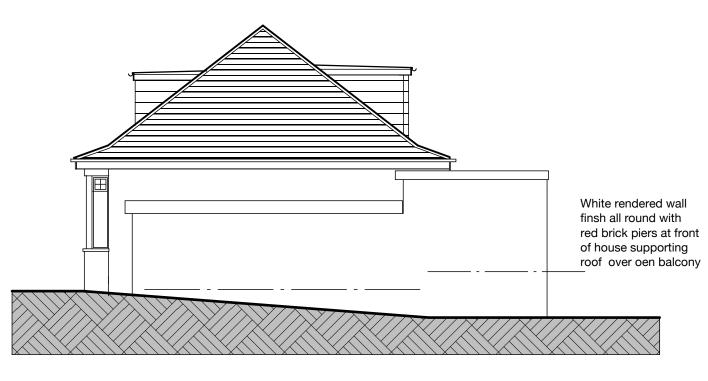
**APPENDIX 5** 

### PLANS/PHOTOGRAPHS/DRAWINGS





FRONT ELEVATION...



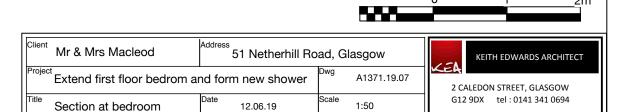
SIDE ELEVATION...

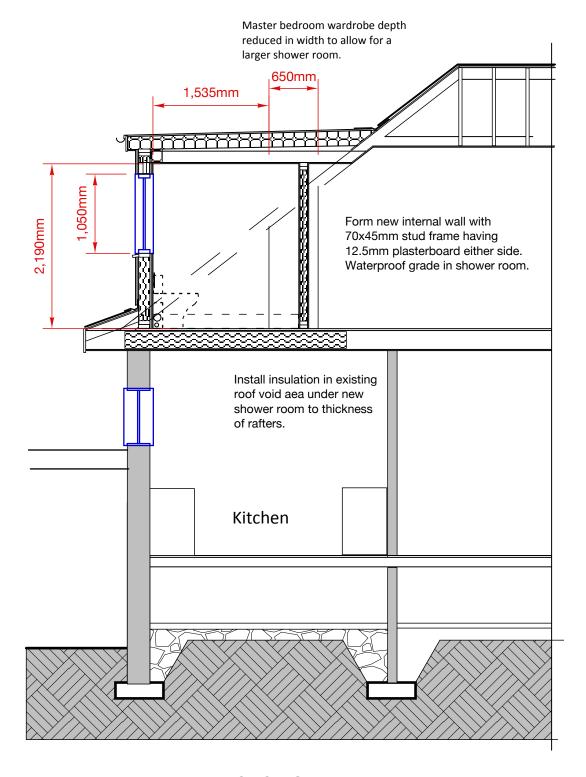


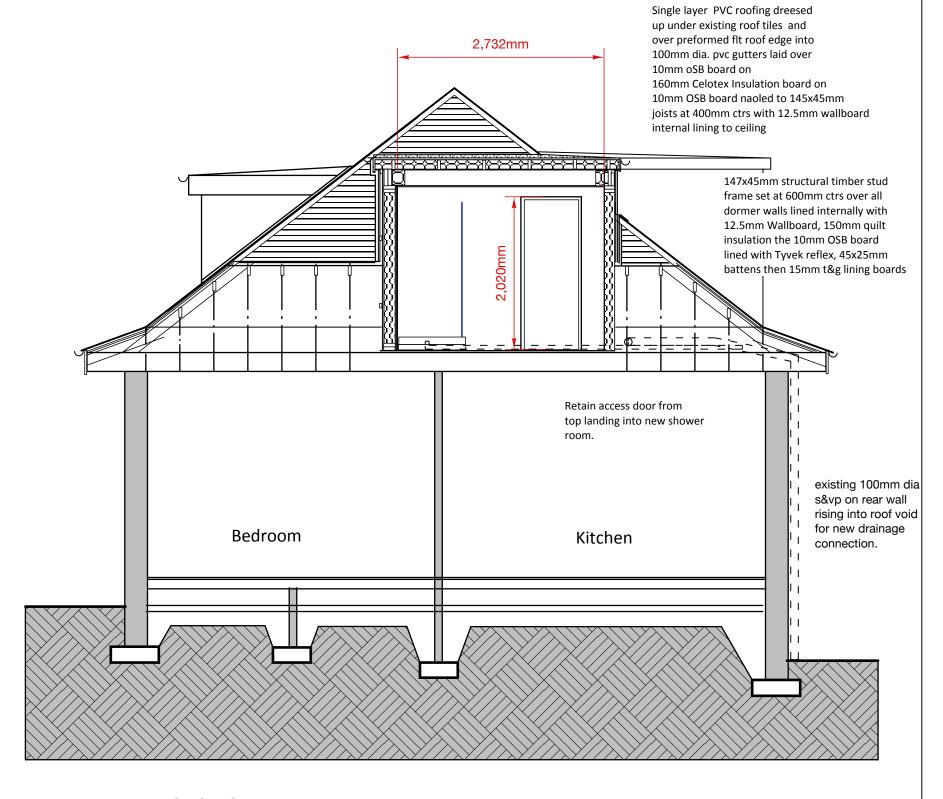
SIDE ELEVATION...

**REAR ELEVATION...** 



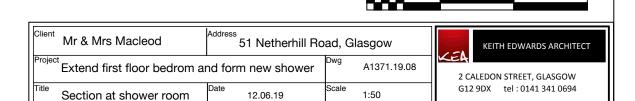


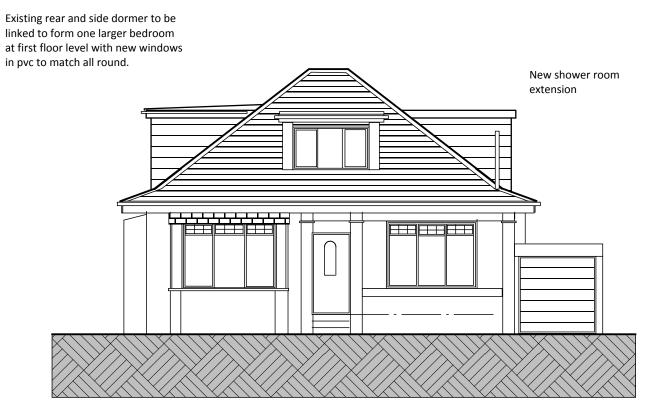


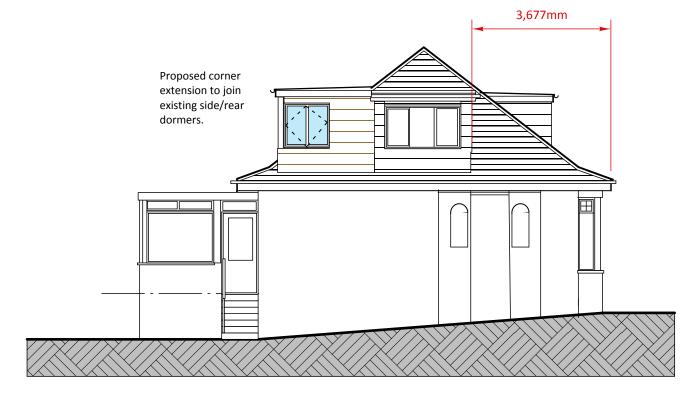


SECTION.. A-A.

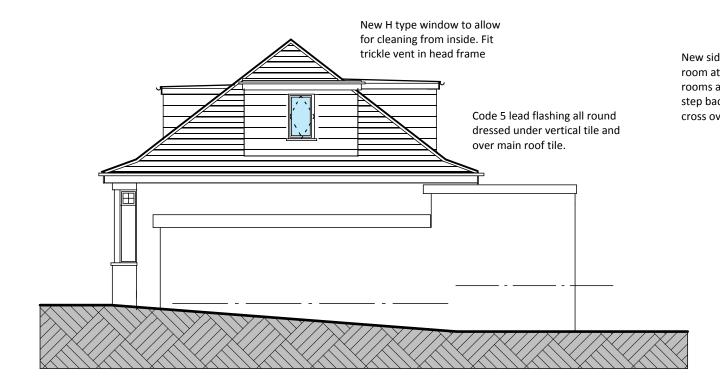
**SECTION... B-B** 







#### FRONT ELEVATION...



#### SIDE ELEVATION...



#### SIDE ELEVATION...

#### **REAR ELEVATION...**



