Date: 7 June 2019 When calling please ask for: Paul O'Neil (Tel No. 0141 577 3011) e-mail:- paul.o'neil@eastrenfrewshire.gov.uk

TO: Councillors A Ireland (Chair), B Cunningham (Vice Chair), A Convery, J Fletcher, J McLean, S Miller and J Swift.

LOCAL REVIEW BODY

A meeting of the Local Review Body will be held in the Council Chamber, Council Headquarters, Eastwood Park, Giffnock on <u>Wednesday, 12 June 2019 at 2.00pm.</u>

The agenda of business is as shown below.

Caroline Innes

C INNES DEPUTY CHIEF EXECUTIVE

AGENDA

- 1. Report apologies for absence.
- 2. Declarations of Interest.
- 3. Notice of Review Review 2019/06 Erection of One and a Half Storey Rear Extension with Increase in Ridge Height and Installation of Dormer Windows at Front and Rear at 44 Eaglesham Road, Clarkston - Report by Deputy Chief Executive (copy attached, pages 3 - 42).
- 4. Notice of Review Review 2019/08 Erection of One and a Half Storey Rear Extension with Installation of Dormer Window at Side; Installation of Hipped Roof over Dormer Window at Front at 73 Beech Avenue, Newton Mearns - Report by Deputy Chief Executive (copy attached, pages 43 - 84).

This document can be explained to you in other languages and can be provided in alternative formats such as large print and Braille. For further information, please contact Customer First on 0141 577 3001 or email customerservices@eastrenfrewshire.gov.uk



EAST RENFREWSHIRE COUNCIL

LOCAL REVIEW BODY

12 June 2019

Report by Deputy Chief Executive

REVIEW OF CASE - REVIEW/2019/06

ERECTION OF ONE AND A HALF STOREY REAR EXTENSION WITH INCREASE IN RIDGE HEIGHT AND INSTALLATION OF DORMER WINDOWS AT FRONT AND REAR AT 44 EAGLESHAM ROAD, CLARKSTON

PURPOSE OF REPORT

1. The purpose of the report is to present the information currently available to allow a review of the decision taken by officers, in terms of the Scheme of Delegation made in terms of Section 43A of the Town and Country Planning (Scotland) Act 1997 as amended by the Planning etc (Scotland) Act 2006 in respect of the application detailed below.

DETAILS OF APPLICATION

2.	Application type:	Full Planning Permission (Ref No:- 2018/0739/TP).
	Applicant:	Mr Martin Connor.
	Proposal:	Erection of one and a half storey rear extension with increase in ridge height and installation of dormer windows at front and rear.
	Location:	44 Eaglesham Road, Clarkston.
	Council Area/Ward:	Clarkston, Netherlee and Williamwood (Ward 4).

REASON FOR REQUESTING REVIEW

3. The applicant has requested a review on the grounds that the Council's Appointed Officer refused the application.

RECOMMENDATIONS

- 4. The Local Review Body is asked to:-
 - (a) consider whether it has sufficient information to allow it to proceed to determine the review without further procedure and, if so, that:-
 - (i) it proceeds to determine whether the decision taken in respect of the application under review should be upheld, reversed or varied; and
 - (ii) in the event that the decision is reversed or varied, the reasons and the detailed conditions to be attached to the decision letter are agreed.

- (b) In the event that further procedure is required to allow it to determine the review, consider:-
 - what further information is required, which parties are to be asked to provide the information and the date by which this is to be provided; and/or;
 - (ii) what procedure or combination of procedures are to be followed in determining the review.

BACKGROUND

5. At the meeting of the Council on 29 April 2009, consideration was given to a report by the Director of Environment seeking the adoption of a new Scheme of Delegation in terms of the new Section 43A of the Town and Country Planning (Scotland) Act 1997, subject to approval of the scheme by Scottish Ministers.

6. The report provided details of the new hierarchy of developments that took effect from 6 April 2009 explaining that the Scheme of Delegation related to those applications within the "local development" category as set out in the Town and Country Planning (Hierarchy of Development) (Scotland) Regulations 2009, but would in future be determined by an "appointed officer". In the Council's case this would be either the Director of Environment or the Head of Roads, Planning and Transportation Service now designated the Head of Environment (Strategic Services).

7. The report highlighted that historically appeals against planning decisions were dealt with by Scottish Ministers. However, following the introduction of the new planning provisions with came into effect on 3 August 2009 all appeals against decisions made in respect of local developments under delegated powers would be heard by a Local Review Body. The Local Review Body would also deal with cases where the appointed officer had failed to determine an application within two months from the date it was lodged.

NOTICE OF REVIEW – STATEMENT OF REASONS FOR REQUIRING THE REVIEW

8. The applicant in submitting the review has stated the reasons for requiring the review of the determination of the application. A copy of the applicant's Notice of Review and Statement of Reasons is attached as Appendix 4.

9. The applicant is entitled to state a preference for the procedure (or combination of procedures) to be followed by the Local Review Body in the determination of the review and has indicated that his stated preference is the assessment of the review documents only, with no further procedure.

10. The Local Review Body is not bound to accede to the applicant's request as to how it will determine the review and will itself decide what procedure will be used in this regard.

11. However, at the meeting of the Local Review Body on 10 August 2016, it was decided that the Local Review Body would carry out unaccompanied site inspections for every review case it received prior to the cases being given initial consideration at a meeting of the Local Review Body.

12. In accordance with the above decision, the Local Review Body will carry out an unaccompanied site inspection on Wednesday, 12 June 2019 immediately before the meeting of the Local Review Body which begins at 2.00pm.

INFORMATION AVAILABLE TO ALLOW REVIEW OF APPLICATION

13. Section 43B of the Planning etc (Scotland) Act 2006 restricts the ability of parties to introduce new material at the review stage. The Local Review Body is advised that the focus of the review should, therefore, be on the material which was before the officer who dealt with the application under the Scheme of Delegation.

14. However, the applicant has submitted new information which was not available to the Appointed Officer at the time the determination of the application was made. The new information relates to another planning application plans close to the applicant's property.

15. Members are advised that Section 43B of The Town and Country Planning (Scotland) Act 1997 as amended by the Planning etc (Scotland) Act 2006 states that:-

- "43B Matters which may be raised in a review under section 43A(8)
 - (1) In a review under section 43A(8), a party to the proceedings is not to raise any matter which was not before the appointed person at the time the determination reviewed was made unless that party can demonstrate—
 - (a) that the matter could not have been raised before that time, or
 - (b) that its not being raised before that time was a consequence of exceptional circumstances.
 - (2) Nothing in subsection (1) affects any requirement or entitlement to have regard to—
 - (a) the provisions of the development plan, or
 - (b) any other material consideration."

16. The applicant has been given an opportunity to explain why the information was not made available to the Appointed Officer at the time the application was determined.

17. In reply, he has stated that the information was not submitted with his application for planning permission as he believed that his application was going to be given favourable consideration and be approved.

18. The Local Review Body must decide whether the new information should be considered as part of the review. In the event that it does, it is recommended, in the interests of equality of opportunity to all parties that the Appointed Officer be given the opportunity to comment on the new information.

19. Members should note that the new information has been excluded from the applicant's 'Notice of Review' form.

20. The information detailed below is appended to this report to assist the Local Review Body in carrying out the review of the decision taken by the Appointed Officer:-

- (a) Application for planning permission Appendix 1 (Pages 7 14);
- (b) Report of Handling by the planning officer under the Scheme of Delegation Appendix 2 (Pages 15 22);
- (c) Decision notice and reasons for refusal Appendix 3 (Pages 23 26); and
- (d) A copy of the applicant's Notice of Review and Statement of Reasons Appendix 4 (Pages 27 34).

21. The applicant has also submitted the drawings listed below (available for inspection within the Planning Division of the Environment Department prior to the meeting and for reference at the meeting) and these are attached as Appendix 5 (Pages 35 - 42).

- (a) Plan of 53 Eaglesham Road, Clarkston East Elevation;
- (b) Plan of 53 Eaglesham Road, Clarkston Elevations;
- (c) Existing Plans, Elevations and Block Plan;
- (d) Refused Location Plan; and
- (e) Refused Plans and Elevations Proposed.

22. The Local Review Body is advised that initial consultation responses and representations received if any, relating to the application will be listed in the planning officer's Report of Handling.

23. All the documents referred to in this report can be viewed online on the Council's website at <u>www.eastrenfrewshire.gov.uk</u> with the exception of any representations that have been made to the application.

RECOMMENDATIONS

24. The Local Review Body is asked to:-

- (a) consider whether it has sufficient information to allow it to proceed to determine the review without further procedure and, if so, that:-
 - (i) it proceeds to determine whether the decisions taken in respect of the application under review should be upheld, reversed or varied; and
 - (ii) in the event that the decision is reversed or varied, the reasons and the detailed conditions to be attached to the decision letter are agreed.
- (b) In the event that further procedure is required to allow it to determine the review, consider:-
 - (i) what further information is required, which parties are to be asked to provide the information and the date by which this is to be provided; and/or;
 - (ii) what procedure or combination of procedures are to be followed in determining the review.

Report Author: Paul O'Neil

Director - Caroline Innes, Deputy Chief Executive

Paul O'Neil, Committee Services Officer e-mail: paul.o'neil@eastrenfrewshire.gov.uk Tel: 0141 577 3011

Date:- June 2019

6

APPENDIX 1

APPLICATION FORM





2 Spiersbridge Way Thornliebank G46 8NG Tel: 0141 577 3001 Email: planning@eastrenfrewshire.gov.uk

Applications cannot be validated until all the necessary documentation has been submitted and the required fee has been paid.

Thank you for completing this application form:

ONLINE REFERENCE 100145567-001

The online reference is the unique reference for your online form only. The Planning Authority will allocate an Application Number when your form is validated. Please quote this reference if you need to contact the planning Authority about this application.

Description of Proposal

Please describe accurately the work proposed: * (Max 500 characters)

Erection of rear extension and new roof extension to form new sleeping accommodation

Has the work already been started and/ or completed? *	
🗙 No 🗌 Yes - Started 🔲 Yes - Completed	
Applicant or Agent Details	
Are you an applicant or an agent? * (An agent is an architect, consultant or someone else acting on behalf of the applicant in connection with this application)	X Applicant Agent

Page 1 of 5

Please enter Applicant of	letails		
Title:	Mr	You must enter a Bu	uilding Name or Number, or both: *
Other Title:		Building Name:	
First Name: *	Martin	Building Number:	44
Last Name: *	Connor	Address 1 (Street): *	Eaglesham Road
Company/Organisation		Address 2:	
Telephone Number: *		Town/City: *	Eaglesham
Extension Number:		Country: *	Scotland
Mobile Number:		Postcode: *	G76 7TW
Fax Number:			
Email Address: *			
Site Address	Details		
Planning Authority:	East Renfrewshire Council		
÷ ·			
	e site (including postcode where a	available):	
		available):	
Full postal address of the	e site (including postcode where a	available):	
Full postal address of the Address 1:	e site (including postcode where a	available):	
Full postal address of the Address 1: Address 2:	e site (including postcode where a	available):	
Full postal address of the Address 1: Address 2: Address 3:	e site (including postcode where a	available):	
Full postal address of the Address 1: Address 2: Address 3: Address 4:	e site (including postcode where a	available):	
Full postal address of the Address 1: Address 2: Address 3: Address 4: Address 5:	e site (including postcode where a 44 EAGLESHAM ROAD CLARKSTON	available):	
Full postal address of the Address 1: Address 2: Address 3: Address 4: Address 5: Town/City/Settlement: Post Code:	e site (including postcode where a 44 EAGLESHAM ROAD CLARKSTON GLASGOW	available):	
Full postal address of the Address 1: Address 2: Address 3: Address 4: Address 5: Town/City/Settlement: Post Code:	e site (including postcode where a 44 EAGLESHAM ROAD CLARKSTON GLASGOW G76 7TW	available):	
Full postal address of the Address 1: Address 2: Address 3: Address 4: Address 5: Town/City/Settlement: Post Code:	e site (including postcode where a 44 EAGLESHAM ROAD CLARKSTON GLASGOW G76 7TW	available):	

10

Pre-Application Discussion				
Have you discussed your proposal	with the planning authority? *		X Yes 🗌 No	
Pre-Application Discussion Details Cont.				
In what format was the feedback g	iven? *			
Meeting Telephone	e 🗌 Letter 🛛 🖾 Em	ail		
Please provide a description of the feedback you were given and the name of the officer who provided this feedback. If a processing agreement [note 1] is currently in place or if you are currently discussing a processing agreement with the planning authority, please provide details of this. (This will help the authority to deal with this application more efficiently.)* (max 500 characters)				
Policy D14 requires that dormer windows should not dominate the existing roof. The (SPG) Supplementary Planning Guidance – Householder Design Guide requires that dormer windows should: Be wholly contained within the roof slope and set below the roof ridge/hip and off the side ridge/hip, Not be built up from the wallhead and be set well back from the eaves, not occupy more than 50% of the area of the roof, have roof, sides and front faces to match the existing house.				
Title:	Ms	Other title:		
First Name:	Fiona	Last Name:	Morrison	
Correspondence Reference Number:	PREAPP/2018/0191	Date (dd/mm/yyyy):	16/08/2018	
Note 1. A Processing agreement in information is required and from wh	• • •	÷ .	••••	
Trees				
Are there any trees on or adjacent	to the application site? *		Yes 🛛 No	
If yes, please mark on your drawing any are to be cut back or felled.	gs any trees, known protected tree	es and their canopy spread close	e to the proposal site and indicate if	
Access and Parkin	ıg			
Are you proposing a new or altered vehicle access to or from a public road? *				
If yes, please describe and show on your drawings the position of any existing, altered or new access points, highlighting the changes you proposed to make. You should also show existing footpaths and note if there will be any impact on these.				
Planning Service Employee/Elected Member Interest				
Is the applicant, or the applicant's spouse/partner, either a member of staff within the planning service or an \Box Yes \boxtimes No elected member of the planning authority? *				
Certificates and Notices				
CERTIFICATE AND NOTICE UNDER REGULATION 15 – TOWN AND COUNTRY PLANNING (DEVELOPMENT MANAGEMENT PROCEDURE) (SCOTLAND) REGULATION 2013				
One Certificate must be completed and submitted along with the application form. This is most usually Certificate A, Form 1, Certificate B, Certificate C or Certificate E.				
Are you/the applicant the sole owner of ALL the land? *				
Is any of the land part of an agricul	tural holding? *		🗌 Yes 🛛 No	

11

Certificate Required

The following Land Ownership Certificate is required to complete this section of the proposal:

Certificate A

Land Ownership Certificate

Connor

Certificate and Notice under Regulation 15 of the Town and Country Planning (Development Management Procedure) (Scotland) Regulations 2013

Certificate A

I hereby certify that -

(1) - No person other than myself/the applicant was an owner (Any person who, in respect of any part of the land, is the owner or is the lessee under a lease thereof of which not less than 7 years remain unexpired.) of any part of the land to which the application relates at the beginning of the period of 21 days ending with the date of the accompanying application.

(2) - None of the land to which the application relates constitutes or forms part of an agricultural holding

Signed:	Mr Martin
On behalf of:	

Date: 01/12/2018

Please tick here to certify this Certificate. *

Checklist – Application for Householder Application

Please take a few moments to complete the following checklist in order to ensure that you have provided all the necessary information in support of your application. Failure to submit sufficient information with your application may result in your application being deemed invalid. The planning authority will not start processing your application until it is valid.			
a) Have you provided a written description of the development to which it relates?. *	🗙 Yes 🗌 No		
b) Have you provided the postal address of the land to which the development relates, or if the land in question has no postal address, a description of the location of the land? *	🗙 Yes 🗌 No		
c) Have you provided the name and address of the applicant and, where an agent is acting on behalf of the applicant, the name and address of that agent.? *	X Yes No		
d) Have you provided a location plan sufficient to identify the land to which it relates showing the situation of the land in relation to the locality and in particular in relation to neighbouring land? *. This should have a north point and be drawn to an identified scale.			
e) Have you provided a certificate of ownership? *	🗙 Yes 🗌 No		
f) Have you provided the fee payable under the Fees Regulations? *	🗙 Yes 🗌 No		
g) Have you provided any other plans as necessary? *	🗙 Yes 🗌 No		
Continued on the next page			

A copy of the other plans and drawings or information necessary to describe the proposals (two must be selected). *				
You can attach these electronic documents later in the process.				
Existing and Proposed elevations.				
Existing and proposed floor plans.				
Cross sections.				
Site layout plan/Block plans (including access).				
Roof plan.				
Photographs and/or photomontages.				
Additional Surveys – for example a tree survey or habitat survey may be needed. In some instances you I Yes I No may need to submit a survey about the structural condition of the existing house or outbuilding.				
A Supporting Statement – you may wish to provide additional background information or justification for your Ves 🗵 No Proposal. This can be helpful and you should provide this in a single statement. This can be combined with a Design Statement if required. *				
You must submit a fee with your application. Your application will not be able to be validated until the appropriate fee has been Received by the planning authority.				
Declare – For Householder Application				
I, the applicant/agent certify that this is an application for planning permission as described in this form and the accompanying Plans/drawings and additional information.				
Declaration Name: Mr Martin Connor				
Declaration Date: 01/12/2018				
Payment Details				
Telephone Payment Reference:				

Created: 01/12/2018 08:53



APPENDIX 2

REPORT OF HANDLING



REPORT OF HANDLING

Application Type: Full Planning Permission This application is a Local Development Ward: 4 -Clarkston, Netherlee And Williamwood Co-ordinates: 257337/:656687 Applicant/Agent: Applicant: Agent: Mr Martin Connor 44 Eaglesham Road Eaglesham Scotland G76 7TW Proposal: Erection of one and a half storey rear extension with increase in ridge height and installation of dormer windows at front and rear Location: 44 Eaglesham Road Clarkston East Renfrewshire G76 7TW CONSULTATIONS/COMMENTS: None. **PUBLICITY:** None. SITE NOTICES: None. SITE HISTORY: 2002/0578/TP Installation of side dormer Approved Subject 10.09.2002 and erection of rear to Conditions extension 2004/1092/TP Erection of one and a half Approved Subject 02.03.2005 storey rear extension to Conditions

REPRESENTATIONS: No representations have been received.

DEVELOPMENT PLAN & GOVERNMENT GUIDANCE: See Appendix 1

SUPPORTING REPORTS: None.

Reference: 2018/0739/TP

ASSESSMENT:

The site comprises a detached bungalow that is situated within an established residential area surrounded by a mix of house types. The property which is set back behind a low boundary wall and hedge currently has a single storey extension at the rear and a detached timber garage within the rear curtilage.

Date Registered: 18th December 2018

It is proposed to increase the ridge height of the original house by approximately 1.4m and extend it to the rear in addition to installing hipped roof dormer windows on the front and rear roof slopes.

The accommodation will comprise additional kitchen and living space on the lower floor and four additional bedrooms, one with en-suite and a further bathroom on the upper floor. Each dormer window will measure approximately 3.4m in width.

The application requires to be assessed against Policies D1 and D14 of the adopted East Renfrewshire Local Development Plan.

Policy D1 requires that all development should not result in a significant loss of character to the surrounding area and Policy D14 requires that extensions should complement the character of the existing building in terms of its style, form and materials.

The adopted Supplementary Planning Guidance: Householder Design Guide (SPG) is also of relevance. The SPG states that extensions to the rear of bungalows should have their ridge line below the ridge of the house. Dormer windows should be wholly contained within the roof slope and set below the roof ridge/hip and the side ridge/hip.

The proposal, by virtue of its design and increased height of the ridge line, results in the loss of the original form of the roof to the detriment of the original character of the dwelling. The massing and scale is significantly out of keeping with what is otherwise a well-proportioned house. This would result in a visually dominant development. This is contrary to Policy D14 and to the specific terms of the SPG. The resultant visual impact of this is considered to significantly detract from the character of the area and will have a detrimental visual impact on neighbouring properties in conflict with Policy D1.

It is considered that the proposal conflicts with the terms of the East Renfrewshire Local Development Plan and should be refused unless material considerations indicate otherwise.

Material considerations would include an established pattern of similar developments within the surrounding area. While there are neighbouring properties that have been extended by way of altering the roof to accommodate dormer windows and a rear extension there are none to this extent. Meetings with the applicant to discuss possible options to reduce the overall scale of the proposal were unsuccessful.

In conclusion, the proposal is considered to dominate and detract from the character and appearance of the property as well as the residential and visual amenity of the neighbouring properties and the immediate locale. The proposal is therefore contrary to Policies D1 and D14 of the adopted East Renfrewshire Local Development Plan and to the terms of the SPG. There are no material considerations that outweigh the terms of the policies. It is therefore recommended that the application is refused.

RECOMMENDATION: Refuse

PLANNING OBLIGATIONS: None.

REASONS FOR REFUSAL:

1. The proposal is contrary to Policy D1 of the adopted East Renfrewshire Local Development Plan, as it will due to its location, height and massing, visually dominate and impinge on the neighbouring properties, to the detriment of the residential and visual amenity of the area.

2. The proposal is contrary to Policy D14 of the adopted East Renfrewshire Local Development Plan and the Supplementary Planning Guidance: Householder Design Guide as, due to its size, massing and height it will have a dominant and detrimental impact on the appearance of the original house.

ADDITIONAL NOTES: None.

ADDED VALUE: None.

BACKGROUND PAPERS:

Further information on background papers can be obtained from Ms Fiona Morrison on 0141 577 3895.

Ref. No.: 2018/0739/TP (FIMO)

DATE: 7th March 2019

DIRECTOR OF ENVIRONMENT

Reference: 2018/0739/TP - Appendix 1

DEVELOPMENT PLAN:

Strategic Development Plan

This proposal raises no strategic issues in terms of the Glasgow and the Clyde Valley Strategic Development Plan and therefore the East Renfrewshire Local Plan is the relevant policy document

Adopted East Renfrewshire Local Development Plan

Policy D1 Detailed Guidance for all Development

Proposals for development should be well designed, sympathetic to the local area and demonstrate that the following criteria have been considered, and, where appropriate, met. In some cases, where the criteria have not been met, a written justification will be required to assist with assessment.

- 1. The development should not result in a significant loss of character or amenity to the surrounding area;
- 2. The proposal should be of a size, scale, massing and density that is in keeping with the buildings in the locality and should respect local architecture, building form, design, and materials;
- 3. The amenity of neighbouring properties should not be adversely affected by unreasonably restricting their sunlight or privacy. Additional guidance on this issue is available in the Daylight and Sunlight Design Guide Supplementary Planning Guidance;
- 4. The development should not impact adversely on landscape character or the green

network, involve a significant loss of trees or other important landscape, greenspace or biodiversity features;

- 5. Developments should incorporate green infrastructure including access, landscaping, greenspace, water management and Sustainable Urban Drainage Systems at the outset of the design process. Where appropriate, new tree or shrub planting should be incorporated using native species. The physical area of any development covered by impermeable surfaces should be kept to a minimum to assist with flood risk management. Further guidance is contained within the Green Network and Environmental Management Supplementary Planning Guidance;
- 6. Development should create safe and secure environments that reduce the scope for anti-social behaviour and fear of crime;
- 7. Developments must be designed to meet disability needs and include provision for disabled access within public areas;
- 8. The Council will not accept 'backland' development, that is, development without a road frontage;
- 9. Parking and access requirements of the Council should be met in all development and appropriate mitigation measures should be introduced to minimise the impact of new development. Development should take account of the principles set out in 'Designing Streets';
- 10. Development should minimise the extent of light pollution caused by street and communal lighting and any floodlighting associated with the development;
- 11. Developments should include provision for the recycling, storage, collection and composting of waste materials;
- 12. Where possible, all waste material arising from construction of the development should be retained on-site for use as part of the new development;
- 13. Where applicable, new development should take into account the legacy of former mining activity;
- 14. Development should enhance the opportunity for and access to sustainable transportation, including provision for bus infrastructure, and particularly walking and cycle opportunities including cycle parking and provision of facilities such as showers/lockers, all where appropriate. The Council will not support development on railways solums or other development that would remove opportunities to enhance pedestrian and cycle access unless mitigation measures have been demonstrated;
- 15. The Council requires the submission of a design statement for national and major developments. Design statements must also be submitted in cases where a local development relates to a site within a conservation area or Category A listed building in line with Planning Advice Note 68: Design Statements.
- 16. Where applicable, developers should explore opportunities for the provision of digital infrastructure to new homes and business premises as an integral part of development.

Policy D14

Extensions to Existing Buildings and Erection of Outbuildings and Garages

Any extensions must complement the existing character of the property, particularly in terms of style, form and materials.

The size, scale and height of any development must be appropriate to the existing building.

In most circumstances, pitched roofs utilising slates or tiles to match the existing house will be the appropriate roof type. Alternatives, such as flat roofs or green roofs, will be considered on a site specific basis.

Side extensions should not create an unbroken or terraced appearance.

The development should avoid over-development of the site by major loss of existing garden space.

Dormer windows should not in general dominate the existing roof, nor rise above or break the existing ridgeline or hip of the roof, and should be finished in materials to match existing roof finishes.

The above are broad requirements and these are further defined in the Householder Design Guide Supplementary Planning Guidance.

GOVERNMENT GUIDANCE: None

Finalised 07/03/19 AC(3)



APPENDIX 3

DECISION NOTICE

AND

REASONS FOR REFUSAL



25

TOWN AND COUNTRY PLANNING (SCOTLAND) ACT 1997 (AS AMENDED BY THE PLANNING ETC (SCOTLAND) ACT 2006) TOWN AND COUNTRY PLANNING (DEVELOPMENT MANAGEMENT PROCEDURE) (SCOTLAND) REGULATIONS 2013

REFUSAL OF PLANNING PERMISSION

Ref. No. 2018/0739/TP

Applicant:

Agent:

Mr Martin Connor 44 Eaglesham Road Eaglesham Scotland G76 7TVV

With reference to your application which was registered on 18th December 2018 for planning permission under the abovementioned Act and Regulations for the following development, viz:-

Erection of one and a half storey rear extension with increase in ridge height and installation of dormer windows at front and rear

at: 44 Eaglesham Road, Clarkston, East Renfrewshire, G76 7TW

the Council in exercise of their powers under the abovementioned Act and Regulations hereby refuse planning permission for the said development.

The reason(s) for the Council's decision are:-

- The proposal is contrary to Policy D1 of the adopted East Renfrewshire Local Development Plan, as it will due to its location, height and massing, visually dominate and impinge on the neighbouring properties, to the detriment of the residential and visual amenity of the area.
- The proposal is contrary to Policy D14 of the adopted East Renfrewshire Local Development Plan and the Supplementary Planning Guidance: Householder Design Guide as, due to its size, massing and height it will have a dominant and detrimental impact on the appearance of the original house.

Dated 7th March 2019



Director of Environment East Renfrewshire Council 2 Spiersbridge Way, Spiersbridge Business Park, Thornliebank, G46 8NG Tel. No. 0141 577 3001

The following drawings/plans have been refused

Plan Description	Drawing Number	Drawing Version	Date on Plan
Location Plan	001		
Plans and Elevations Proposed	010		

GUIDANCE NOTE FOR REFUSAL OF LOCAL DEVELOPMENTS DETERMINED UNDER DELEGATED POWERS

REVIEW BY EAST RENFREWSHIRE COUNCIL'S LOCAL REVIEW BODY

1. If the applicant is aggrieved by a decision to refuse permission (or by an approval subject to conditions), the applicant may require the planning authority to review the case under section 43A of the Town and Country Planning (Scotland) Act 1997 within three months from the date of this notice. A Notice of Review can be submitted online at www.eplanning.scotland.gov.uk... Please note that beyond the content of the appeal or review forms, **you cannot normally raise new matters** in support of an appeal or review, unless you can demonstrate that the matter could not have been raised before, or that its not being raised before is a consequence of exceptional circumstances. Following submission of the notice, you will receive an acknowledgement letter informing you of the date of the Local Review Body meeting or whether further information is required.

2. If permission to develop land is refused or granted subject to conditions and the owner of the land claims that the land has become incapable of reasonably beneficial use in its existing state and cannot be rendered capable of reasonably beneficial use by the carrying out of any development which has been or would be permitted, the owner of the land may serve on the planning authority a purchase notice requiring the purchase of the owner of the land's interest in the land in accordance with Part 5 of the Town and Country Planning (Scotland) Act 1997.

CONTACT DETAILS

East Renfrewshire Council Development Management Service 2 Spiersbridge Way, Spiersbridge Business Park, Thornliebank, G46 8NG

General Inquiry lines 0141 577 3895 or 0141 577 3878 Email planning@eastrenfrewshire.gov.uk

APPENDIX 4

NOTICE OF REVIEW

AND

STATEMENT OF REASONS





2 Spiersbridge Way Thornliebank G46 8NG Tel: 0141 577 3001 Email: planning@eastrenfrewshire.gov.uk

Applications cannot be validated until all the necessary documentation has been submitted and the required fee has been paid.

Thank you for completing this application form:

ONLINE REFERENCE 100145567-003

The online reference is the unique reference for your online form only. The Planning Authority will allocate an Application Number when your form is validated. Please quote this reference if you need to contact the planning Authority about this application.

Applicant or Agent Details

Are you an applicant or an agent? * (An agent is an architect, consultant or someone else acting

on behalf of the applicant in connection with this application)

X Applicant Agent

Applicant Details

Please enter Applicant de	etails		
Title:	Mr	You must enter a Bu	uilding Name or Number, or both: *
Other Title:		Building Name:	
First Name: *	Martin	Building Number:	44
Last Name: *	Connor	Address 1 (Street): *	Eaglesham Road
Company/Organisation		Address 2:	
Telephone Number: *		Town/City: *	Clarkston
Extension Number:		Country: *	Scotland
Mobile Number:		Postcode: *	G76 7TW
Fax Number:			
Email Address: *			

Page 1 of 4

3	N
-	v

Site Address Details					
Planning Authority: East Renfrewshire Council					
Full postal address of the site (including postcode where available):					
Address 1: 44 EAGLESHAM ROAD					
Address 2:	CLARKSTON				
Address 3:	Address 3:				
Address 4:					
Address 5:					
Town/City/Settlement:	GLASGOW				
Post Code:	G76 7TW				
Please identify/describe the location of the site or sites					
Northing	656687	Easting	257337		
Description of Proposal Please provide a description of your proposal to which your review relates. The description should be the same as given in the application form, or as amended with the agreement of the planning authority: * (Max 500 characters) Erection of one and a half storey rear extension and installation of dormer windows at front and rear					
Type of Application					
What type of application did you submit to the planning authority? *					
 Application for planning permission (including householder application but excluding application to work minerals). Application for planning permission in principle. Further application. Application for approval of matters specified in conditions. 					

What does your review relate to? *				
Refusal Notice.				
Grant of permission with Conditions imposed.				
No decision reached within the prescribed period (two months after validation date or any agreed extension) – deemed refusal.				
Statement of reasons for seeking review				
You must state in full, why you are a seeking a review of the planning authority's decision (or failure to make a decision). Your statement must set out all matters you consider require to be taken into account in determining your review. If necessary this can be provided as a separate document in the 'Supporting Documents' section: * (Max 500 characters)				
Note: you are unlikely to have a further opportunity to add to your statement of appeal at a la all of the information you want the decision-maker to take into account.	ater date, so it is essential that you produce			
You should not however raise any new matter which was not before the planning authority a the time expiry of the period of determination), unless you can demonstrate that the new ma time or that it not being raised before that time is a consequence of exceptional circumstance.	tter could not have been raised before that			
We wish to request a planning condition for the following reasons and further noted in the attached in the supporting documents section: 1. We believe the decision did not take into account the precedent set by approving other applications within the area - see notes 2. We believe the recommendations noted within in the East Renfrewshire Design guides have been met 3. We believe that the advise giving by the planning authority made no reference to the reasons given within the refusal				
Have you raised any matters which were not before the appointed officer at the time the Determination on your application was made? *				
If yes, you should explain in the box below, why you are raising the new matter, why it was not raised with the appointed officer before your application was determined and why you consider it should be considered in your review: * (Max 500 characters)				
Please provide a list of all supporting documents, materials and evidence which you wish to to rely on in support of your review. You can attach these documents electronically later in the				
- statement on the decision notice and response to each point raised				
Application Details				
Please provide details of the application and decision.				
What is the application reference number? *	2018/0739/TP			
What date was the application submitted to the planning authority? * 03/12/2018				
What date was the decision issued by the planning authority? *	07/03/2019			

Review Proce	edure	
The Local Review Body will decide on the procedure to be used to determine your review and may at any time during the review process require that further information or representations be made to enable them to determine the review. Further information may be required by one or a combination of procedures, such as: written submissions; the holding of one or more hearing sessions and/or inspecting the land which is the subject of the review case.		
	e to a conclusion, in your opinion, based on a review of the relevant informa y further procedures? For example, written submission, hearing session, si	
In the event that the Loc	al Review Body appointed to consider your application decides to inspect t	he site, in your opinion:
Can the site be clearly seen from a road or public land? *		🗙 Yes 🗌 No
Is it possible for the site	to be accessed safely and without barriers to entry? *	🗙 Yes 🗌 No
Checklist – Application for Notice of Review		
Please complete the following checklist to make sure you have provided all the necessary information in support of your appeal. Failure to submit all this information may result in your appeal being deemed invalid.		
Have you provided the n	ame and address of the applicant?. *	🗙 Yes 🗌 No
Have you provided the d review? *	late and reference number of the application which is the subject of this	X Yes 🗌 No
	ng on behalf of the applicant, have you provided details of your name ed whether any notice or correspondence required in connection with the you or the applicant? *	X Yes No N/A
· · ·	tement setting out your reasons for requiring a review and by what on of procedures) you wish the review to be conducted? *	X Yes No
Note: You must state, in full, why you are seeking a review on your application. Your statement must set out all matters you consider require to be taken into account in determining your review. You may not have a further opportunity to add to your statement of review at a later date. It is therefore essential that you submit with your notice of review, all necessary information and evidence that you rely on and wish the Local Review Body to consider as part of your review.		
	all documents, material and evidence which you intend to rely on s) which are now the subject of this review *	X Yes 🗌 No
Note: Where the review relates to a further application e.g. renewal of planning permission or modification, variation or removal of a planning condition or where it relates to an application for approval of matters specified in conditions, it is advisable to provide the application reference number, approved plans and decision notice (if any) from the earlier consent.		
Declare – No	tice of Review	
I/We the applicant/agent certify that this is an application for review on the grounds stated.		
Declaration Name:	Mr Martin Connor	
Declaration Date:	09/05/2019	

32

Ref. No. 2018/0739/TP

Erection of one and a half storey rear extension with increase in ridge height and installation of dormer windows at front and rear

at: 44 Eaglesham Road, Clarkston, East Renfrewshire, G76 7TW

With regards to the decision for the above property, we would like to make the following comments in response to the applications decisions and wish to add some commentary in support of our application within the appeal.

Point 1:

The proposal is contrary to Policy D1 of the adopted East Renfrewshire Local Development Plan, as it will due to its location, height and massing, visually dominate and impinge on the neighbouring properties, to the detriment of the residential and visual amenity of the area.

Applicant's response:

In regards to the Policy D1 and the note that we impinge on the neighbouring properties we wish to note that the following sections we have complied with and have followed the context in which our property is situated:

1. The development should not result in a significant loss of character or amenity to the surrounding area; - we believe that no loss of character has occurred with the design and follows the precedents set by other developments in the surrounding arear, must notably the properties at:

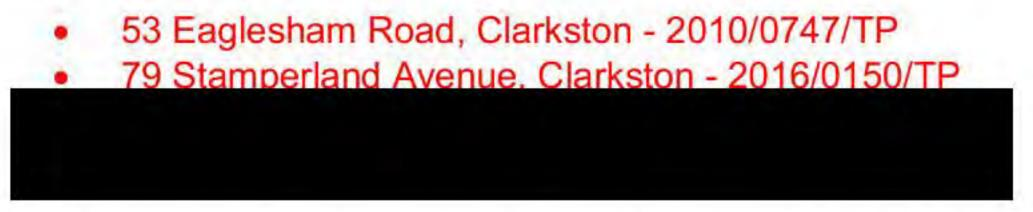
- 53 Eaglesham Road, Clarkston 2010/0747/TP
- 79 Stamperland Avenue, Clarkston 2016/0150/TP

In relation to the application at 79 Stamperland Avenue - 2016/0150/TP the planning officer was quoted as noted the following: 'Whilst the extension is relatively large in terms of its footprint, it is nevertheless readily accommodated within the site. Furthermore, it's hipped roof design is considered to generally compliment the character and design of the existing house and as such, it would not detract from the character or amenity of the wider area.'

In relation to the application at 53 Eaglesham Road, Clarkston - 2010/0747/TP the planning officer is quoted as stating the following: 'The front and rear hipped roof dormers are also considered to compliment the character and design of the dwelling.'

Each of these statements, furthermore reenforcethe precedents set and approved in the area in the last few years, all of which align with the design intent within this application.

2. The proposal should be of a size, scale, massing and density that is in keeping with the buildings in the locality and should respect local architecture, building form, design, and materials; we believe that the scale and character of the properties along Eaglesham Road vary greatly and that the design and follows the precedents set by other developments in the surrounding arear, must notably the properties at:



In our opinion all other remaining points numbered 3 – 16 have been met within the confines of the design or are not applicable to this application.

Point 2:

The proposal is contrary to Policy D14 of the adopted East Renfrewshire Local Development Plan and the Supplementary Planning Guidance: Householder Design Guide as, due to its size, massing and height it will have a dominant and detrimental impact on the appearance of the original house.

In regards to Policy D14 and the note that design is dominant and detrimental impact on the original house we note the following and demonstrate compliance with the standards:

Any extensions must complement the existing character of the property, particularly in terms of style, form and materials. - we believe that the style, form and materials of the proposed extensions matches and compliments the existing property

The size, scale and height of any development must be appropriate to the existing building. - we believe that the size, scale and height of the properties along Eaglesham Road vary greatly and that the design and follows the precedents set by other developments in the surrounding arear, must notably the properties at :

- 53 Eaglesham Road, Clarkston 2010/0747/TP ٠
- 79 Stamperland Avenue, Clarkston 2016/0150/TP ٠

Dormer windows should not in general dominate the existing roof, nor rise above or break the existing ridgeline or hip of the roof, and should be finished in materials to match existing roof finishes. We have followed below extract from the East Renfrewshire Design guide where noted

In response to the claim that the dormer does not meet the guidelines Dormer windows should...

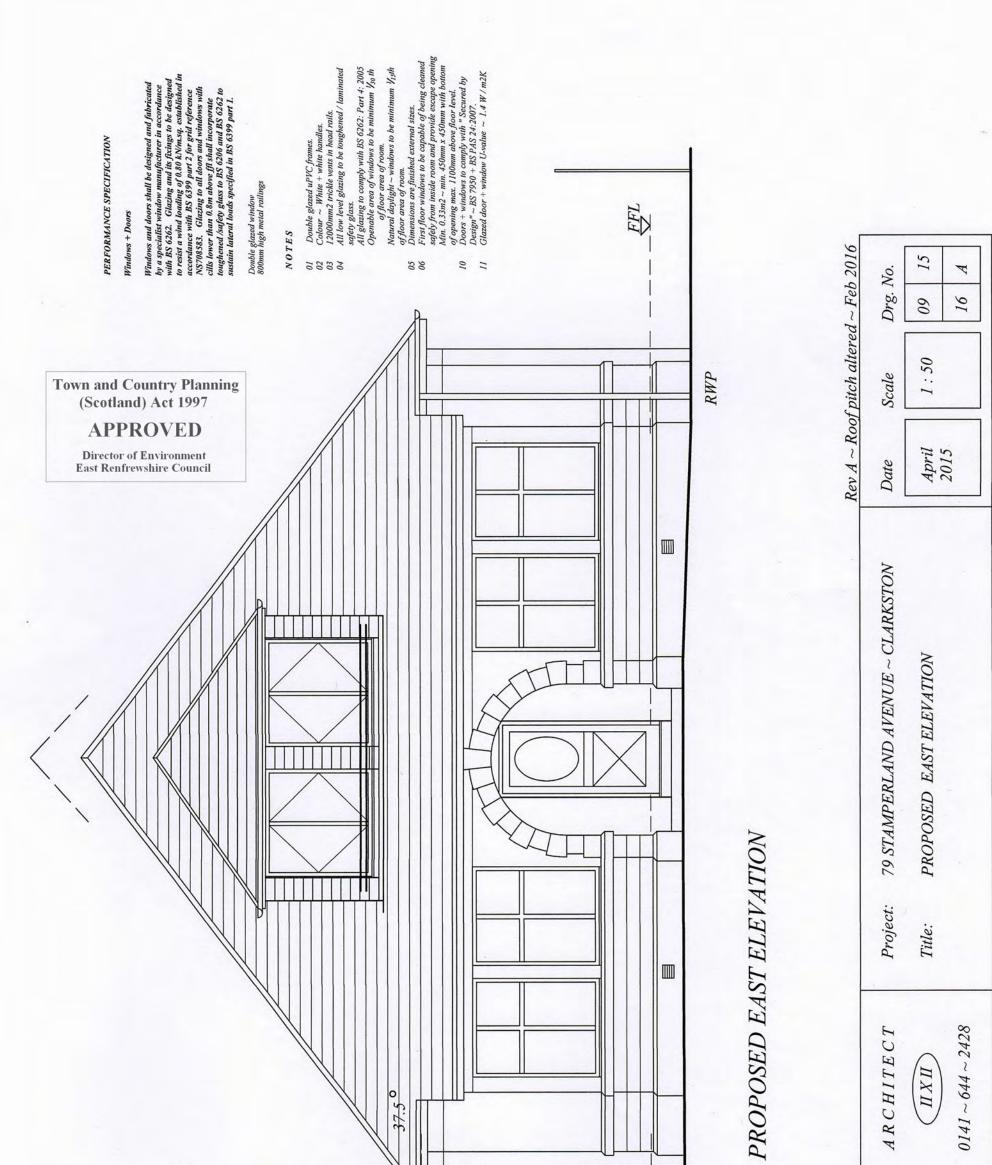
- Be wholly contained within the roof slope and set below the roof ridge/hip and off the side . ridge/hip. - The proposed dormer meets the design as noted
- Be aligned vertically with windows/doors below. The proposed dormer meets the design as . noted
- Have a high proportion of glazing. The proposed dormer meets the design as noted •
- Not built up from wallhead and be set well back from the eaves. The proposed dormer . meets the design as noted
- Not extend right up to the gable end or shared boundary on a semi-detached or terrace ٠ house. - Not applicable
- Not occupy more than 50% of the area of the roof. The proposed dormer meets the design ٠ as noted
- Have roof, sides and front faces finished in tiles/slates to match the existing house. The • proposed dormer meets the design as noted
- Be positioned centrally in a hipped roof The proposed dormer meets the design as noted .

It is our opinion that the guidelines have been meet and that they follow the surrounding character of the area. We have also followed and met the pre-application advice which was previously in support of the drawings and design pending the small changes to the dormer windows.

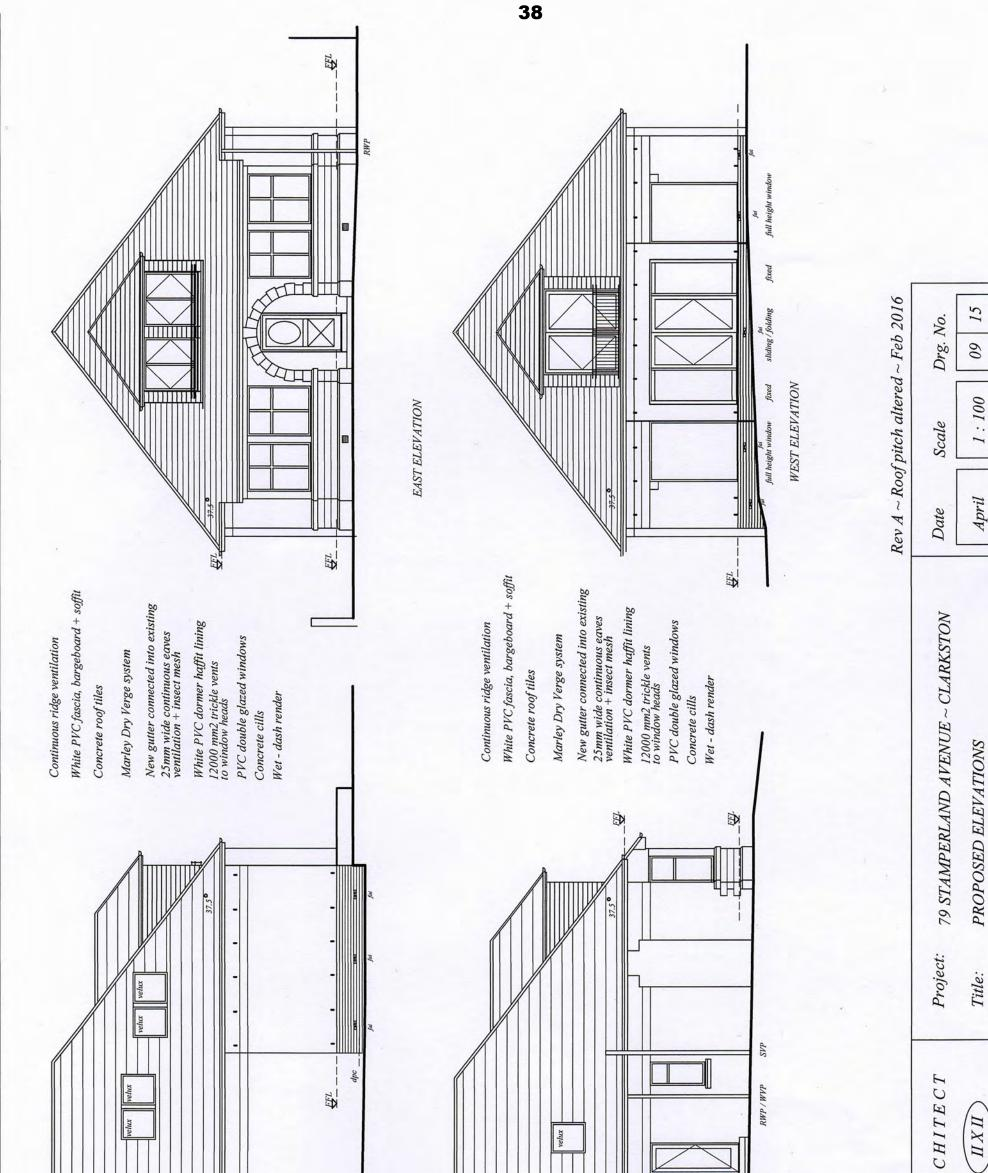
APPENDIX 5

PLANS/PHOTOGRAPHS/DRAWINGS





White PVC fascia, bargeboard + soffit New gutter connected into existing FFL FFL Replace existing windows with new PVC double glazed windows 25mm wide continuous eaves ventilation + insect mesh Continuous ridge ventilation Marley Dry Verge system White PVC dormer lining Concrete roof tiles



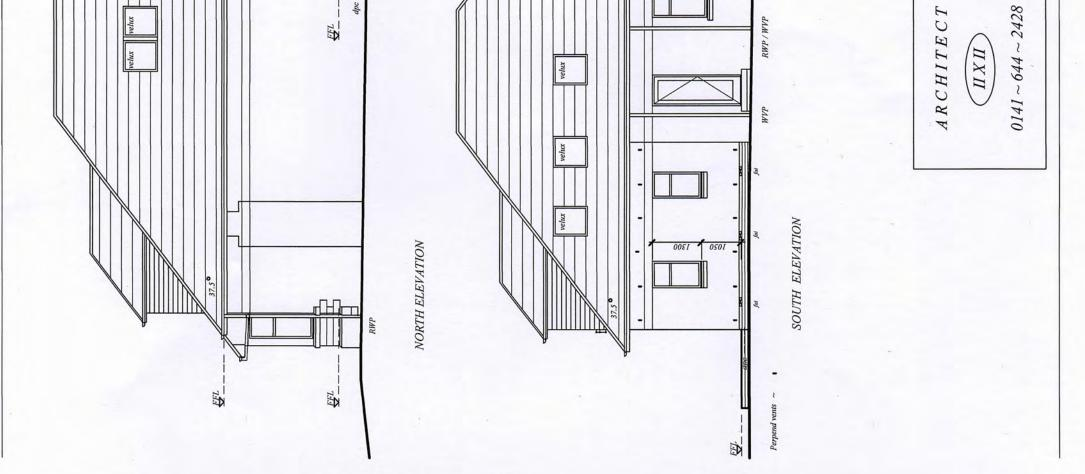
A

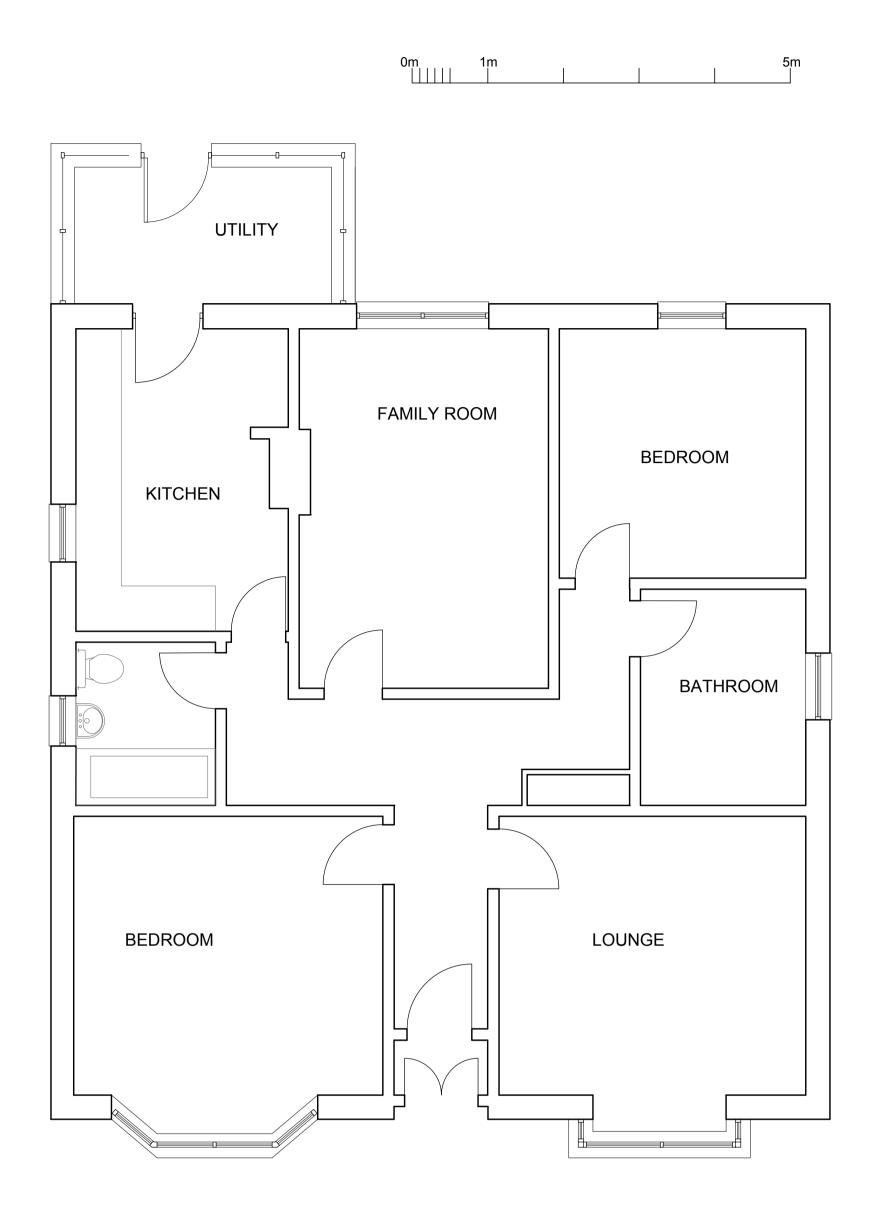
08

1:100

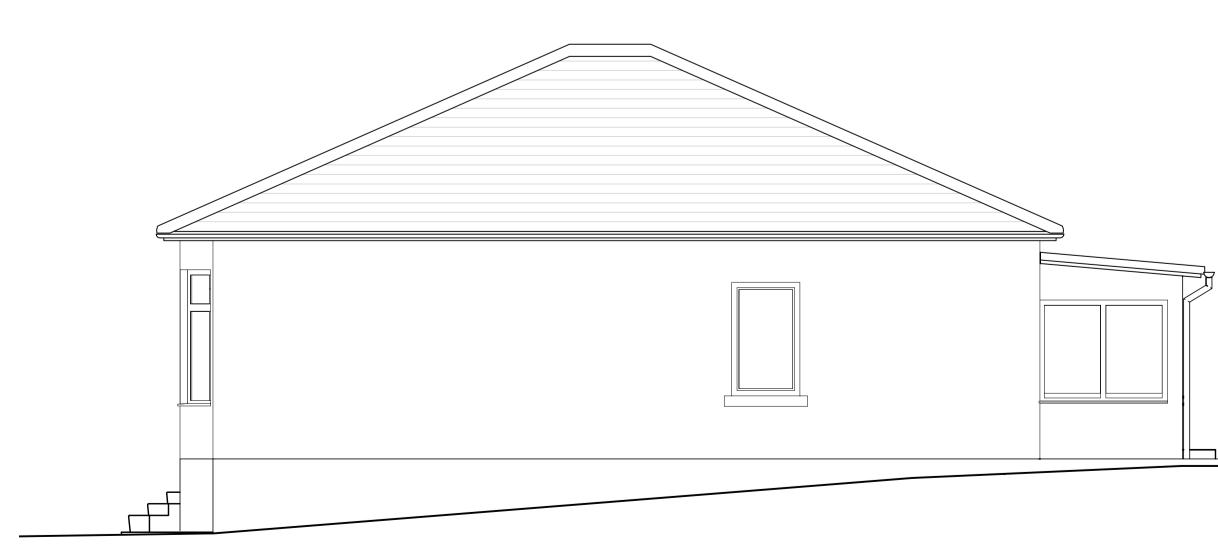
April 2015

PROPOSED ELEVATIONS





GROUND FLOOR PLAN - 1:50







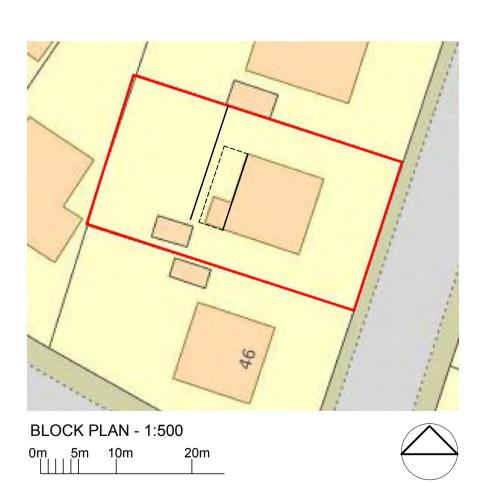


FRONT ELEVATION - 1:50



WALLS: RENDER - HUNG TILE TO DORMER

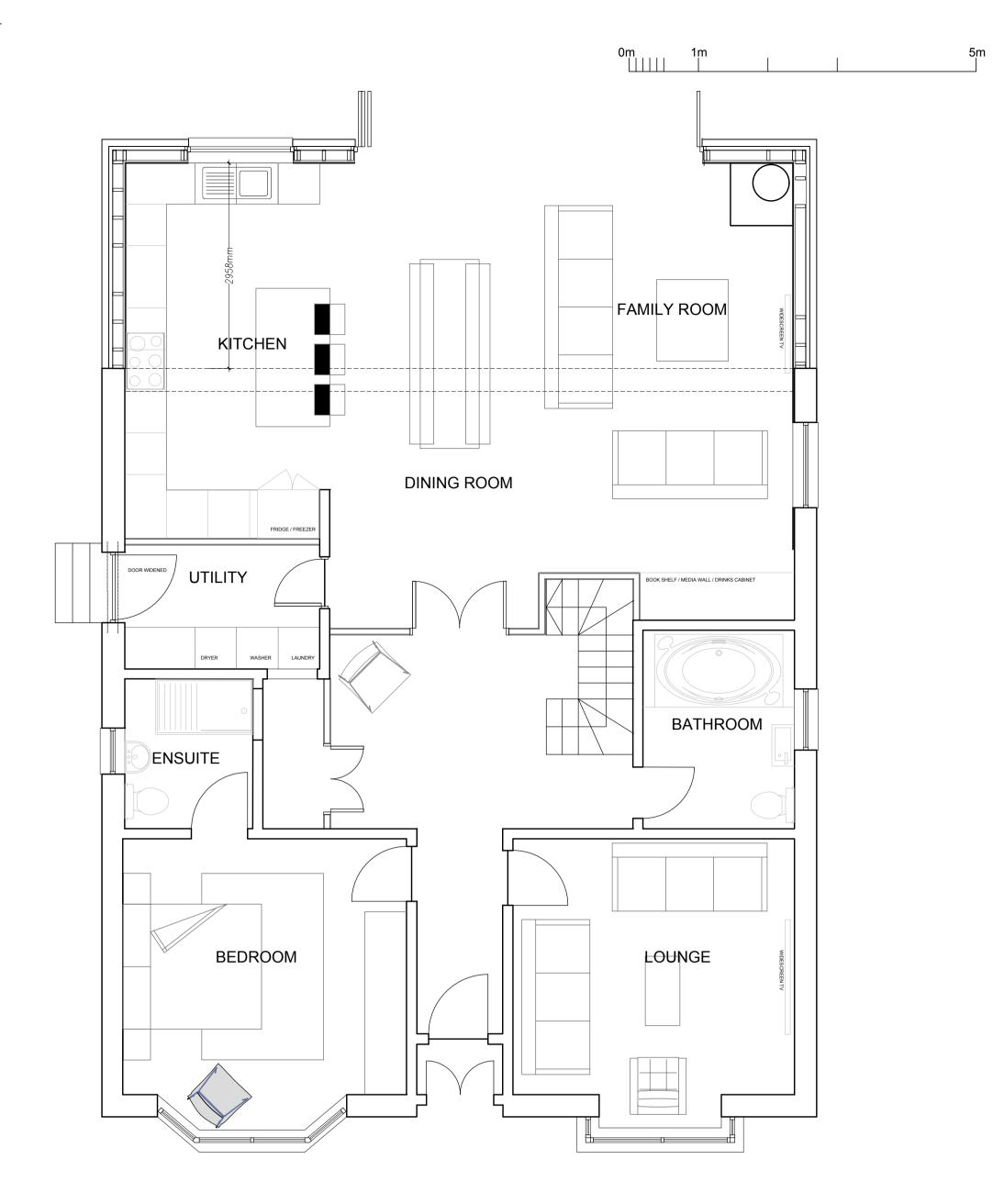
WINDOWS / DOORS: WHITE TO MATCH EXISTING



С	lient	Mr & Mrs M & G Connor	project no.	1033	
			drawing no.	002	revision #
p	oroject	44 EAGLESHAM ROAD	scale	1:50 @ A1	
		CLARKSTON G76 7TW	status	PLANNING	
d	Irawing	EXISTING & PROPOSED			
		PLANS, SECTION & ELEVATIONS BLOCK & LOCATION PLANS	date	NOV 2018	



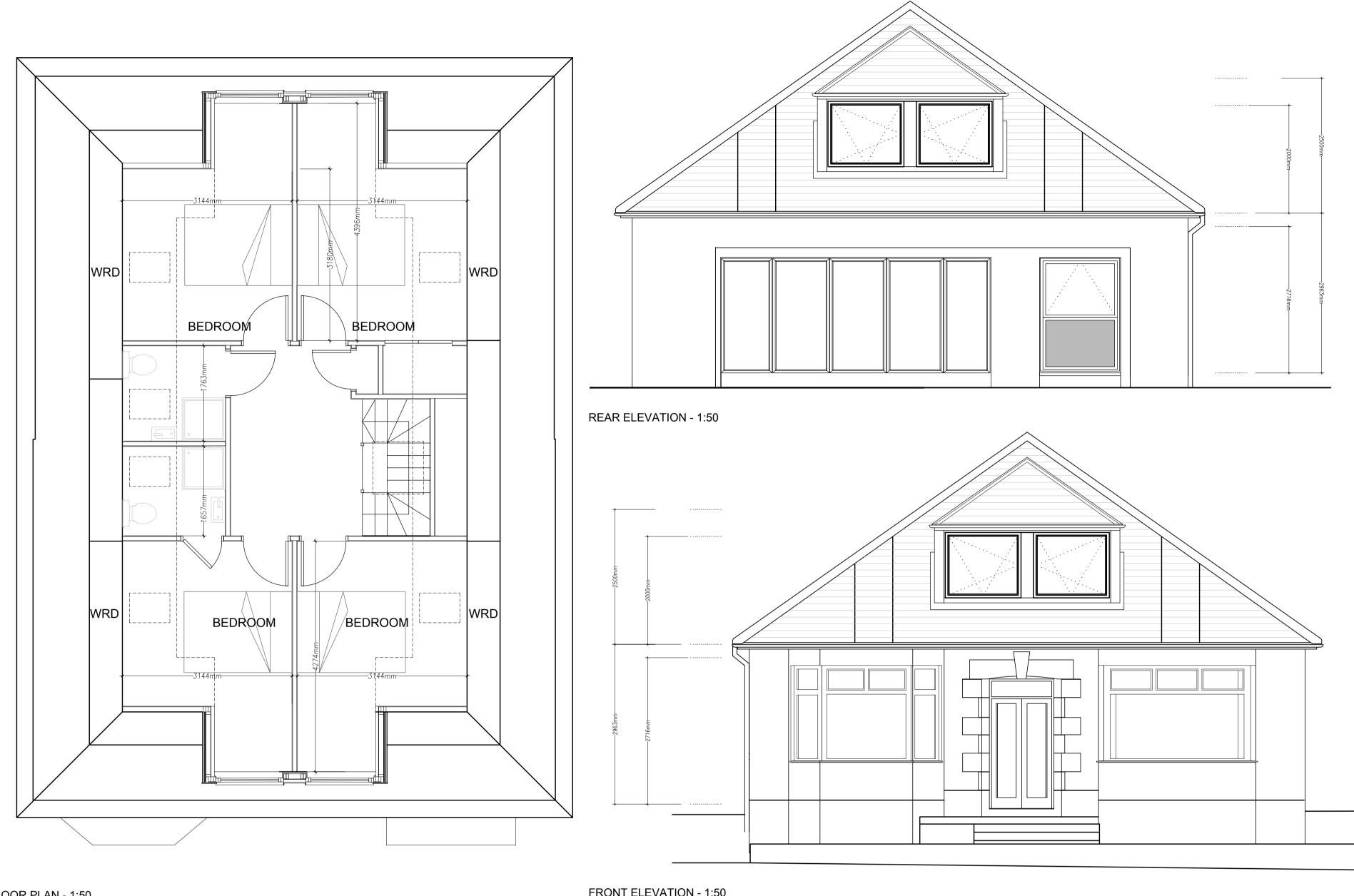
LOCATION PLAN 1:1250 TO 44 EAGLESHAM ROAD, G73 7TW



GROUND FLOOR PLAN - 1:50



41



FIRST FLOOR PLAN - 1:50

FRONT ELEVATION - 1:50

WALLS: RENDER - HUNG TILE TO DORMER WINDOWS / DOORS: WHITE TO MATCH EXISTING

date	description		

PLANS, SECTION & ELEVATIONS

BLOCK & LOCATION PLANS

date

NOV 2018



EAST RENFREWSHIRE COUNCIL

LOCAL REVIEW BODY

12 June 2019

Report by Deputy Chief Executive

REVIEW OF CASE - REVIEW/2019/08

ERECTION OF ONE AND HALF STOREY REAR EXTENSION WITH INSTALLATION OF DORMER WINDOW AT SIDE; INSTALLATION OF HIPPED ROOF OVER DORMER WINDOW AT FRONT AT 73 BEECH AVENUE, NEWTON MEARNS

PURPOSE OF REPORT

1. The purpose of the report is to present the information currently available to allow a review of the decision taken by officers, in terms of the Scheme of Delegation made in terms of Section 43A of the Town and Country Planning (Scotland) Act 1997 as amended by the Planning etc (Scotland) Act 2006 in respect of the application detailed below.

DETAILS OF APPLICATION

2. Application type: Full Planning Permission (Ref No:- 2019/0152/	2.	nission (Ref I	Full Planning	Application type:	2.
--	----	----------------	---------------	-------------------	----

- Applicant: Mr and Mrs J Fitzpatrick.
- Proposal: Erection of one and a half storey rear extension with installation of dormer window at side; installation of hipped roof over dormer window at front.
- Location: 73 Beech Avenue, Newton Mearns.

Council Area/Ward: Newton Mearns South and Eaglesham (Ward 5).

REASON FOR REQUESTING REVIEW

3. The applicants have requested a review on the grounds that the Council's Appointed Officer refused the application.

RECOMMENDATIONS

- 4. The Local Review Body is asked to:-
 - (a) consider whether it has sufficient information to allow it to proceed to determine the review without further procedure and, if so, that:-
 - (i) it proceeds to determine whether the decision taken in respect of the application under review should be upheld, reversed or varied; and
 - (ii) in the event that the decision is reversed or varied, the reasons and the detailed conditions to be attached to the decision letter are agreed.

- (b) In the event that further procedure is required to allow it to determine the review, consider:-
 - (i) what further information is required, which parties are to be asked to provide the information and the date by which this is to be provided; and/or;
 - (ii) what procedure or combination of procedures are to be followed in determining the review.

BACKGROUND

5. At the meeting of the Council on 29 April 2009, consideration was given to a report by the Director of Environment seeking the adoption of a new Scheme of Delegation in terms of the new Section 43A of the Town and Country Planning (Scotland) Act 1997, subject to approval of the scheme by Scottish Ministers.

6. The report provided details of the new hierarchy of developments that took effect from 6 April 2009 explaining that the Scheme of Delegation related to those applications within the "local development" category as set out in the Town and Country Planning (Hierarchy of Development) (Scotland) Regulations 2009, but would in future be determined by an "appointed officer". In the Council's case this would be either the Director of Environment or the Head of Roads, Planning and Transportation Service now designated the Head of Environment (Strategic Services).

7. The report highlighted that historically appeals against planning decisions were dealt with by Scottish Ministers. However, following the introduction of the new planning provisions with came into effect on 3 August 2009 all appeals against decisions made in respect of local developments under delegated powers would be heard by a Local Review Body. The Local Review Body would also deal with cases where the appointed officer had failed to determine an application within two months from the date it was lodged.

NOTICE OF REVIEW – STATEMENT OF REASONS FOR REQUIRING THE REVIEW

8. The applicants in submitting the review have stated the reasons for requiring the review of the determination of the application. A copy of the applicants' Notice of Review and Statement of Reasons is attached as Appendix 4.

9. The applicants are entitled to state a preference for the procedure (or combination of procedures) to be followed by the Local Review Body in the determination of the review and have indicated that their stated preferences are further written submissions and a site inspection.

10. The Local Review Body is not bound to accede to the applicants' request as to how it will determine the review and will itself decide what procedure will be used in this regard.

11. However, at the meeting of the Local Review Body on 10 August 2016, it was decided that the Local Review Body would carry out unaccompanied site inspections for every review case it received prior to the cases being given initial consideration at a meeting of the Local Review Body.

12. In accordance with the above decision, the Local Review Body will carry out an unaccompanied site inspection on Wednesday, 12 June 2019 immediately before the meeting of the Local Review Body which begins at 2.00pm.

INFORMATION AVAILABLE TO ALLOW REVIEW OF APPLICATION

13. Section 43B of the Planning etc (Scotland) Act 2006 restricts the ability of parties to introduce new material at the review stage. The Local Review Body is advised that the focus of the review should, therefore, be on the material which was before the officer who dealt with the application under the Scheme of Delegation.

14. However, the applicants have submitted new information which was not available to the Appointed Officer at the time the determination of the application was made. The new information relates to photographs of other properties.

15. Members are advised that Section 43B of The Town and Country Planning (Scotland) Act 1997 as amended by the Planning etc (Scotland) Act 2006 states that:-

- "43B Matters which may be raised in a review under section 43A(8)
 - (1) In a review under section 43A(8), a party to the proceedings is not to raise any matter which was not before the appointed person at the time the determination reviewed was made unless that party can demonstrate—
 - (a) that the matter could not have been raised before that time, or
 - (b) that its not being raised before that time was a consequence of exceptional circumstances.
 - (2) Nothing in subsection (1) affects any requirement or entitlement to have regard to—
 - (a) the provisions of the development plan, or
 - (b) any other material consideration."

16. The applicants have been given an opportunity to explain why the information was not made available to the Appointed Officer at the time the application was determined.

17. In reply, the applicants' agent has advised that his clients thought the photographs were relevant to their case and that is why they were submitted with the 'Notice of Review' form.

18. The Local Review Body must decide whether the new information should be considered as part of the review. In the event that it does, it is recommended, in the interests of equality of opportunity to all parties that the Appointed Officer be given the opportunity to comment on the new information.

19. Members should note that the new information has been excluded from the applicant's 'Notice of Review' form.

20. The information detailed below is appended to this report to assist the Local Review Body in carrying out the review of the decision taken by the Appointed Officer:-

- (a) Application for planning permission Appendix 1 (Pages 47 52);
- (b) Report of Handling by the planning officer under the Scheme of Delegation - Appendix 2 (Pages 53 - 60);
- (c) Decision notice and reasons for refusal Appendix 3 (Pages 61 66); and
- (d) A copy of the applicants' Notice of Review and Statement of Reasons Appendix 4 (Pages 67 76).

21. The applicant has also submitted the drawings listed below (available for inspection within the Planning Division of the Environment Department prior to the meeting and for reference at the meeting) and these are attached as Appendix 5 (Pages 77 - 84).

- (a) Refused Location Plan;
- (b) Refused Block Plan;
- (c) Refused Existing Proposed Front Elevation;
- (d) Refused Existing Proposed Side and Rear Elevations;
- (e) Refused Existing Proposed Ground Floor Plan; and
- (f) Refused Existing Proposed First Floor Plan.

22. The Local Review Body is advised that initial consultation responses and representations received if any, relating to the application will be listed in the planning officer's Report of Handling.

23. All the documents referred to in this report can be viewed online on the Council's website at <u>www.eastrenfrewshire.gov.uk</u> with the exception of any representations that have been made to the application.

RECOMMENDATIONS

24. The Local Review Body is asked to:-

- (a) consider whether it has sufficient information to allow it to proceed to determine the review without further procedure and, if so, that:-
 - (i) it proceeds to determine whether the decisions taken in respect of the application under review should be upheld, reversed or varied; and
 - (ii) in the event that the decision is reversed or varied, the reasons and the detailed conditions to be attached to the decision letter are agreed.
- (b) In the event that further procedure is required to allow it to determine the review, consider:-
 - what further information is required, which parties are to be asked to provide the information and the date by which this is to be provided; and/or;
 - (ii) what procedure or combination of procedures are to be followed in determining the review.

Report Author: Paul O'Neil

Director - Caroline Innes, Deputy Chief Executive

Paul O'Neil, Committee Services Officer e-mail: paul.o'neil@eastrenfrewshire.gov.uk Tel: 0141 577 3011

Date:- June 2019

APPENDIX 1

APPLICATION

FOR

PLANNING PERMISSION



2019/015245P.

RECEIVED

~8 MAR 2019

HOUSEHOLDER APPLICATION FOR PLANNING PERMISSION

Town and Country Planning (SCOTLAND) ACT 1997

The Town and Country Planning (Development Management Procedure) (SCOTLAND) REGULATIONS

2013

Please refer to the accompanying Guidance Notes when completing this application PLEASE NOTE IT IS FASTER AND SIMPLER TO SUBMIT PLANNING APPLICATIONS

D		່ ງ	Agent's Details (if any)
	ELECTRONICALLY	i VIA	https://www.eplanning.scot
7,7,47 8	5 C.C. 7 J 74W 1 OK4 4 1 1 1 2		

1. Applicant's Details 2. Agent's Details (if any)							
TitleMR Y MRSRef No.ForenameT.ForenameSurnameFirzpannickSurname							
Company NameCompany NameBuilding No./Name73Address Line 1Building No./NameAddress Line 1BEEECH ALEAddress Line 2Address Line 1Address Line 2Address Line 2Town/CityGLASGM							
Postcode Telephone Mobile Fax Email	Postcode G 77 Postcode G 42 9 UT Telephone Telephone 0777.3 20 9 20 4 Mobile Mobile Fax Fax						
3. Address or Location of Proposed Development (please include postcode) 73, BEECH AVE, NENTON MESS 677 NB. If you do not have a full site address please identify the location of the site(s) in your accompanying							
documentation.							
4. Describe the Proposed Works Please describe accurately the work proposed: Reme 11/2 Storedy EXTENSE ADDER MISTER LOFF WONV Have the works already been started or completed Yes No If yes, please state date of completion, or if not completed, the start date: Date started: Date completed:							

If yes, please explain why work has already taken place in advance of making this application.
5. Pre-Application Discussion
Have you received any advice from the planning authority in relation to this proposal? Yes No
If yes, please provide details about the advice below:
In what format was the advice given? Meeting 🗍 Telephone call 🗍 Letter 🗌 Email 🗍
Have you agreed or are you discussing a Processing Agreement with the planning authority? Yes 🗌 No 🦳
Please provide a description of the advice you were given and who you received the advice from:
Name: Date: Ref No.:
6. Trees
If yes, please show on drawings any trees (including known protected trees) and their canopy spread as they relate to the proposed site and indicate if any are to be cut back or felled.
7. Changes to Vehicle Access and Parking
Are you proposing a new altered vehicle access to or from a public road? Yes No
If yes, please show in your drawings the position of any existing, altered or new access and explain the changes you propose to make. You should also show existing footpaths and note if there with be any impact on these.
Are you proposing any changes to public paths, public rights of way or Yes No
If yes, please show on your drawings the position of any affected areas and explain the changes you propose to make, including arrangement for continuing or alternative public access.
How many vehicle parking spaces (garaging and open parking) currently Exist on the application site?
How many vehicle parking spaces (garaging and open parking) do you propose on the site? (i.e. the total of existing and any new spaces or reduced number of spaces)
Please show on your drawings the position of existing and proposed parking spaces and identify if these are for the use of particular types of vehicles (e.g. parking for disabled people, coaches, HGV vehicles, etc.

- 51
8. Planning Service Employee/Elected Member Interest
Are you / the applicant / the applicant's spouse or partner, a member of staff within the planning service or an elected member of the planning authority?
Or, are you / the applicant / the applicant's spouse or partner a close relative of a member of staff in the planning service or elected member of the planning authority?
If you have answered yes please provide details:
DECLARATION
I, the applicant / agent certify that this is an application for planning permission and that accompanying plans/drawings and additional information are provided as part of this application. I hereby confirm that the information given in this form is true and accurate to the best of my knowledge.
I, the applicant/agent hereby certify that the attached Land Ownership Certificate has been completed
I, the applicant/agent hereby certify that requisite notice has been given to other land owners and /or agricultural tenants
Signature: Name: JOHN A HVFFm Date: 7/3/19
Any personal data that you have been asked to provide on this from will be held and processed in accordance with the requirements of the 1998 Data Protection Act.
* WHEN CONSIDERING OUR APPLICATION WE WOULD
LIKE YOU TO TAKE INTO ACCOUNT OTHER SIMILAR
EXTENSIONS CARELED OUT IN CLOSE PROXIMITY TO
US. NOS 79, 80, 81 AND 91 BEECH AVE,
NO 77 BEETH AUE NEXT DOOR WAS A DETACHED
BUNGALOW & IS NOW A DETACHED 2 STOREY VILLA.
Nos 40,52 457 Hajerwood Ave And
NOS 42,58 & 64 LARCHFIELD AVE. X.

LAND OWNERSHIP CERTIFICATES

52

Town and Country Planning (Scotland) Act 1997 Regulation 15 of the Town and Country Planning (Development Management Procedure) (Scotland) Regulations 2013

CERTIFICATE A, B, C, D OR CERTIFICATE E MUST BE COMPLETED BY ALL APPLICANTS

CERTIFICATE A

Certificate A is for use where the applicant is the only owner of the land to which the application relates and none of the land is agricultural land.

I hereby certify that -

- (1) No person other than myself Method Fit And as owner of any part of the land to which the application relates at the beginning of the period of 21 days ending with the date of the application.
- (2) None of the land to which the application relates constitutes or forms part of agricultural land

Signed:				 	_
On behalf of:	Ne fms	617	PATRIC]
Date:	7/3/19]

CERTIFICATE B

Certificate B is for use where the applicant is not the owner or sole owner of the land to which the application relates and/or where the land is agricultural land and where all owners/agricultural tenants have been identified.

I hereby certify that -

(1) I have served notice on every person other than myself who, at the beginning of the period of 21 days ending with the date of the application was owner of any part of the land to which the application relates. These persons are:

Name	Address	Date of Service of Notice

(2) None of the land to which the application relates constitutes or forms part of agricultural land

ОГ

(3) The land or part of the land to which the application relates constitutes or forms part of agricultural land and I have served notice on every person other than myself who, at the beginning of the period of 21 days ending with the date of the application was an agricultural tenant. These persons are:

APPENDIX 2

REPORT OF HANDLING



REPORT OF HANDLING

Reference: 2019/0152/TP

Date Registered: 8th March 2019

Application Type: Full Planning Permission

This application is a Local Development

Ward: Co-ordinates:	5 -Newton Mearns South And Eaglesham 254243/:655831				
Applicant/Agent:	Applicant:	Agent:			
	Mr & Mrs J Fitzpartick	J.A Hutton			
	73 Beech Avenue	Flat 0/1			
	Newton Mearns	69 Millbrae Road			
	East Renfrewshire	Langside			
	G77 5QR	Glasgow			
		G42 9UT			

 Proposal:
 Erection of one and a half storey rear extension with installation of dormer window at side; installation of hipped roof over dormer window at front

 Location:
 73 Beech Avenue

 Newton Mearns
 East Renfrewshire

 G77 5QR

CONSULTATIONS/COMMENTS: None.

- PUBLICITY: None.
- SITE NOTICES: None.
- SITE HISTORY: None.

REPRESENTATIONS: No representations have been received.

DEVELOPMENT PLAN & GOVERNMENT GUIDANCE: See Appendix 1

SUPPORTING REPORTS: No reports have been submitted for consideration as part of this application.

ASSESSMENT:

The site is on an established residential street that is predominantly comprised of bungalows and contains some two storey properties. Many of the properties in the vicinity of the site have been altered and extended. The site contains a detached bungalow with a pyramidal roof. There is a flat roofed dormer window on its principal elevation. The dwelling is finished in a combination of brick, render and concrete roof tiles.

The proposal is to erect a one and a half storey rear extension, install of a side dormer window with a hipped roof and install of a hipped roof over the existing front dormer window. The extension would introduce a 7.9 metre long roof ridgeline that would form a clipped gable at the rear. The footprint of the extension would be the width of the dwelling and project 4 metres from the current rear elevation. No information has been provided on materials.

55

The proposal must be assessed against Policies D1 and D14 of the adopted Local Development Plan and Supplementary Planning Guidance on Householder Design (SPG). The proposal should complement the existing character of the dwelling and not result in a significant loss of character to the surrounding area. It should be of a size, scale and massing that is in keeping with the dwelling and surrounding built form. Dormer windows should be contained wholly within the roof slope and be set below the roof ridge. The amenity of neighbouring properties should not be adversely affected by unreasonably restricting sunlight or privacy.

The half hipped roof at the rear of the extension would be a different roof design from the front of the dwelling. It is considered that the design of the roof would significantly increase the scale and massing and the dwelling, particularly when combined with the side dormer window and extended ridgeline. It is considered that the extent of the increase would overwhelm the original form of the dwelling to the detriment of its existing visual character and appearance.

It is acknowledged that that there are nearby examples of rear extensions which are of a similar design to the proposal. However, it is not considered that these examples are numerous enough to define the built character of the area. Furthermore, these extensions were built before the adoption of the SPG. The proposal is of a scale and massing that is out of keeping with most of the bungalows on the street and introduces a roof type that is not typical of the surrounding area. For these reasons, it is not considered that the proposal respects the existing character of the area.

The dormer windows would be wholly contained within the roof slope and set below the roof ridge. However, as explained above, it is considered that the combination of the side dormer window with the scale of the extension would dominate the original form of the dwelling.

Due to the size and orientation of the extension and the size of the site and adjacent plots, it is not considered that the extension would have an adverse impact on the amenity of neighbouring properties. It is not considered that the proposed side dormer window would result in an adverse increase in overlooking due to its proposed use for non-habitable rooms.

It should be noted that an email was sent to the agent explaining that the half hipped roof would not be supported and that a hipped roof would be considered more appropriate. The agent requested that the proposal be determined without any amendments.

To conclude, it is considered that the proposed extension combined with the side dormer window would be dominant and not of a scale or massing that is in keeping with the original dwelling or the predominant surrounding built form. It is therefore considered that the proposal is contrary to policy and that there are no material considerations that outweigh the Local Development Plan.

RECOMMENDATION: Refuse

PLANNING OBLIGATIONS: None.

REASONS:

- 1. The proposal is contrary to Policy D1 of the adopted East Renfrewshire Local Development Plan as it would significantly detract from the character of the surrounding area as its scale and massing would be out of keeping with the predominant surrounding built form.
- 2. The proposal is contrary to Policy D14 of the adopted East Renfrewshire Local Development Plan as it would be dominant and not of a scale or massing that complements the existing visual character or appearance of the dwelling.

3. The proposal is contrary to the Supplementary Planning Guidance on Householder Design as the extension would introduce a new roof type that, in combination with the proposed side dormer, would significantly increase the scale and massing of the dwelling to the detriment of the appearance of the dwelling and surrounding area.

ADDITIONAL NOTES: None.

ADDED VALUE: None

BACKGROUND PAPERS:

Further information on background papers can be obtained from Mr David Haney on 0141 5773854.

Ref. No.: 2019/0152/TP (DAHA)

DATE: 7th May 2019

DIRECTOR OF ENVIRONMENT

Reference: 2019/0152/TP - Appendix 1

DEVELOPMENT PLAN:

Strategic Development Plan

This proposal raises no strategic issues in terms of the Glasgow and the Clyde Valley Strategic Development Plan and therefore the East Renfrewshire Local Plan is the relevant policy document

Adopted East Renfrewshire Local Development Plan

Policy D1 - Detailed Guidance for all Development

Proposals for development should be well designed, sympathetic to the local area and demonstrate that the following criteria have been considered, and, where appropriate, met. In some cases, where the criteria have not been met, a written justification will be required to assist with assessment.

- 1. The development should not result in a significant loss of character or amenity to the surrounding area;
- 2. The proposal should be of a size, scale, massing and density that is in keeping with the buildings in the locality and should respect local architecture, building form, design, and materials;
- 3. The amenity of neighbouring properties should not be adversely affected by unreasonably restricting their sunlight or privacy. Additional guidance on this issue is available in the Daylight and Sunlight Design Guide Supplementary Planning Guidance;
- 4. The development should not impact adversely on landscape character or the green network, involve a significant loss of trees or other important landscape, greenspace or biodiversity features;
- 5. Developments should incorporate green infrastructure including access, landscaping, greenspace, water management and Sustainable Urban Drainage Systems at the outset

of the design process. Where appropriate, new tree or shrub planting should be incorporated using native species. The physical area of any development covered by impermeable surfaces should be kept to a minimum to assist with flood risk management. Further guidance is contained within the Green Network and Environmental Management Supplementary Planning Guidance;

- 6. Development should create safe and secure environments that reduce the scope for anti-social behaviour and fear of crime;
- 7. Developments must be designed to meet disability needs and include provision for disabled access within public areas;
- 8. The Council will not accept 'backland' development, that is, development without a road frontage;
- 9. Parking and access requirements of the Council should be met in all development and appropriate mitigation measures should be introduced to minimise the impact of new development. Development should take account of the principles set out in 'Designing Streets';
- 10. Development should minimise the extent of light pollution caused by street and communal lighting and any floodlighting associated with the development;
- 11. Developments should include provision for the recycling, storage, collection and composting of waste materials;
- 12. Where possible, all waste material arising from construction of the development should be retained on-site for use as part of the new development;
- 13. Where applicable, new development should take into account the legacy of former mining activity;
- 14. Development should enhance the opportunity for and access to sustainable transportation, including provision for bus infrastructure, and particularly walking and cycle opportunities including cycle parking and provision of facilities such as showers/lockers, all where appropriate. The Council will not support development on railways solums or other development that would remove opportunities to enhance pedestrian and cycle access unless mitigation measures have been demonstrated;
- 15. The Council requires the submission of a design statement for national and major developments. Design statements must also be submitted in cases where a local development relates to a site within a conservation area or Category A listed building in line with Planning Advice Note 68: Design Statements.
- 16. Where applicable, developers should explore opportunities for the provision of digital infrastructure to new homes and business premises as an integral part of development.

Policy D14 - Extensions to Existing Buildings and Erection of Outbuildings and Garages Any extensions must complement the existing character of the property, particularly in terms of style, form and materials.

The size, scale and height of any development must be appropriate to the existing building. In most circumstances, pitched roofs utilising slates or tiles to match the existing house will be the appropriate roof type. Alternatives, such as flat roofs or green roofs, will be considered on a site specific basis.

Side extensions should not create an unbroken or terraced appearance.

The development should avoid over-development of the site by major loss of existing garden space.

Dormer windows should not in general dominate the existing roof, nor rise above or break the existing ridgeline or hip of the roof, and should be finished in materials to match existing roof finishes.

The above are broad requirements and these are further defined in the Householder Design Guide Supplementary Planning Guidance.

GOVERNMENT GUIDANCE:

Given the size and scale of the development it is not considered that government guidance is a relevant material consideration.

Finalised 7th May 2019 – AC(1)



APPENDIX 3

DECISION NOTICE

AND

REASONS FOR REFUSAL



TOWN AND COUNTRY PLANNING (SCOTLAND) ACT 1997 (AS AMENDED BY THE PLANNING ETC (SCOTLAND) ACT 2006) TOWN AND COUNTRY PLANNING (DEVELOPMENT MANAGEMENT PROCEDURE) (SCOTLAND) REGULATIONS 2013

REFUSAL OF PLANNING PERMISSION

Ref. No. 2019/0152/TP

Applicant:

Mr & Mrs J Fitzpartick 73 Beech Avenue Newton Mearns East Renfrewshire G77 5QR Agent: J A Hutton Flat 0/1 69 Millbrae Road Langside Glasgow G42 9UT

With reference to your application which was registered on 8th March 2019 for planning permission under the abovementioned Act and Regulations for the following development, viz:-

Erection of one and a half storey rear extension with installation of dormer window at side; installation of hipped roof over dormer window at front

at: 73 Beech Avenue Newton Mearns East Renfrewshire G77 5QR

The Council in exercise of their powers under the abovementioned Act and Regulations hereby refuse planning permission for the said development.

The reason(s) for the Council's decision are:-

- The proposal is contrary to Policy D1 of the adopted East Renfrewshire Local Development Plan as it would significantly detract from the character of the surrounding area as its scale and massing would be out of keeping with the predominant surrounding built form.
- The proposal is contrary to Policy D14 of the adopted East Renfrewshire Local Development Plan as it would be dominant and not of a scale or massing that complements the existing visual character or appearance of the dwelling.
- 3. The proposal is contrary to the Supplementary Planning Guidance on Householder Design as the extension would introduce a new roof type that, in combination with the proposed side dormer, would significantly increase the scale and massing of the dwelling to the detriment of the appearance of the dwelling and surrounding area.

Dated 7th May 2019

Director of Environment East Renfrewshire Council 2 Spiersbridge Way, Spiersbridge Business Park, Thornliebank, G46 8NG Tel. No. 0141 577 3001

The following drawings/plans have been refused

Plan Description	Drawing Number	Drawing Version	Date on Plan
Location Plan			
Block Plan Proposed			
Elevations Existing and Proposed	4248/1		
Elevations Existing and Proposed	4248/2		
Existing and proposed floor plans	4248/3		
Existing and proposed floor plans	4248/4		

GUIDANCE NOTE FOR REFUSAL OF LOCAL DEVELOPMENTS DETERMINED UNDER DELEGATED POWERS

REVIEW BY EAST RENFREWSHIRE COUNCIL'S LOCAL REVIEW BODY


1. If the applicant is aggrieved by a decision to refuse permission (or by an approval subject to conditions), the applicant may require the planning authority to review the case under section 43A of the Town and Country Planning (Scotland) Act 1997 within three months from the date of this notice. A Notice of Review can be submitted online at www.eplanning.scotland.gov.uk... Please note that beyond the content of the appeal or review forms, **you cannot normally raise new matters** in support of an appeal or review, unless you can demonstrate that the matter could not have been raised before, or that its not being raised before is a consequence of exceptional circumstances. Following submission of the notice, you will receive an acknowledgement letter informing you of the date of the Local Review Body meeting or whether further information is required.

2. If permission to develop land is refused or granted subject to conditions and the owner of the land claims that the land has become incapable of reasonably beneficial use in its existing state and cannot be rendered capable of reasonably beneficial use by the carrying out of any development which has been or would be permitted, the owner of the land may serve on the planning authority a purchase notice requiring the purchase of the owner of the land's interest in the land in accordance with Part 5 of the Town and Country Planning (Scotland) Act 1997.

CONTACT DETAILS

East Renfrewshire Council Development Management Service 2 Spiersbridge Way, Spiersbridge Business Park, Thornliebank, G46 8NG

General Inquiry lines 0141 577 3895 or 0141 577 3878 Email planning@eastrenfrewshire.gov.uk



APPENDIX 4

NOTICE OF REVIEW

AND

STATEMENT OF REASONS





20 MAY 2019

NOTICE OF REVIEW

Under Section 43A(8) Of the Town and County Planning (SCOTLAND) ACT 1997 (As amended) in Respect of Decisions on Local Developments

69

The Town and Country Planning (Schemes of Delegation and Local Review Procedure) (SCOTLAND) Regulations 2013

The Town and Country Planning (Appeals) (SCOTLAND) Regulations 2013

IMPORTANT: Please read and follow the guidance notes provided when completing this form. Failure to supply all the relevant information could invalidate your notice of review.

PLEASE NOTE IT IS FASTER AND SIMPLER TO SUBMIT PLANNING APPLICATIONS ELECTRONICALLY VIA https://www.eplanning.scot

1. Applicant's Details 2. Agent's Details (if any)						
Title Forename Surname	MR & MRS JOHN FITZPATRICK	Ref No. Forename Sumame	JOHN HUSTON			
Company Name Building No./Name Address Line 1 Address Line 2 Town/City	73 BEECH AVE NEWTON MEARLIS CLASGON	Company Name Building No./Name Address Line 1 Address Line 2 Town/City	FLATO/I, 69 MILLBRAE ROAD LANKSIDE GLASGIN			
Postcode G42 907 Telephone Telephone Mobile 07773 209204 Fax Fax Email JAplanning @, gmaile um 3. Application Details EMST RENTRE Condents						
Planning authority's application reference number Site address						
73, BEECH QUE, NENTON MEDDENS						
Description of propos	ed development					
Propose	PROPOSED 11/2 STOREY EXTENSION TO REAR					

70	
Date of application $7/3/19$ Date of decision (if any) $1/5/19$	
Note. This notice must be served on the planning authority within three months of the date of decision ne from the date of expiry of the period allowed for determining the application.	otice or
4. Nature of Application	
Application for planning permission (including householder application)	
Application for planning permission in principle	
Further application (including development that has not yet commenced and where a time limit has been imposed; renewal of planning permission and/or modification, variation or removal of a planning condition)	
Application for approval of matters specified in conditions	
5. Reasons for seeking review	· · ·
Refusal of application by appointed officer	
Failure by appointed officer to determine the application within the period allowed for determination of the application	
Conditions imposed on consent by appointed officer	
6. Review procedure	· · · · · · · · · · · · · · · · · · ·
The Local Review Body will decide on the procedure to be used to determine your review and may at any time during the review process require that further information or representations be made to enable them to determine the review. Further information may be required by one or a combination of procedures, such as: written submissions; the holding of one or more hearing sessions and/or inspecting the land which is the subject of the review case.	
Please indicate what procedure (or combination of procedures) you think is most appropriate for the handling of your review. You may tick more than one box if you wish the review to be conducted by a combination of procedures.	
Further written submissions One or more hearing sessions Site inspection	म्न
Assessment of review documents only, with no further procedure	Ō
If you have marked either of the first 2 options, please explain here which of the matters (as set out in you statement below) you believe ought to be subject of that procedure, and why you consider further submis hearing necessary.	ur sions or a
WHEN APPLICATION WAS SUBMITTED, WE GAVE SEVERAL ADDESSES OF SIMILAR PROPERTIES IN CLOSE PROXIMITY TO OVRS, HAD THE SOME EXTENSION !	
7. Site inspection	
In the event that the Local Review Body decides to inspect the review site, in your opinion:	
Can the site be viewed entirely from public land? Is it possible for the site to be accessed safely, and without barriers to entry? みみても ていしけら いいし BE OPEN For Access To RETAR	

If there are reasons why you think the Local Review Body would be unable to undertake an unaccompanied site inspection, please explain here:

71

8. Statement

You must state, in full, why you are seeking a review on your application. Your statement must set out all matters you consider require to be taken into account in determining your review. <u>Note:</u> you may not have a further opportunity to add to your statement of review at a later date. It is therefore essential that you submit with your notice of review, all necessary information and evidence that you rely on and wish the Local Review Body to consider as part of your review.

If the Local Review Body issues a notice requesting further information from any other person or body, you will have a period of 14 days in which to comment on any additional matter which has been raised by that person or body.

State here the reasons for your notice of review and all matters you wish to raise. If necessary, this can be continued or provided in full in a separate document. You may also submit additional documentation with this form.

PLEASE SEE ATTACHED LETTER! & PICALES. FROM CLIENT. Have you raised any matters which were not before the appointed officer at the time your application was determined? Yes No If yes, please explain below a) why your are raising new material b) why it was not raised with the appointed officer before your application was determined and c) why you believe it should now be considered with your review.

9. List of Documents and Evidence

Please provide a list of all supporting documents, materials and evidence which you wish to submit with your notice of review

72

SHOWING EXISTING & PROPOSED PLANS + Deas EVENATIONS. BLOCK of LOCATIN PLANS PHOTOGRAPHS LETTER FROM CLIENTS. Note. The planning authority will make a copy of the notice of review, the review documents and any notice of the procedure of the review available for inspection at an office of the planning authority until such time as the review is determined. It may also be available on the planning authority website. **10. Checklist** Please mark the appropriate boxes to confirm that you have provided all supporting documents and evidence relevant to your review: Full completion of all parts of this form ন্দি Statement of your reasons for requesting a review 7 All documents, materials and evidence which you intend to rely on (e.g. plans and drawings or other documents) which are now the subject of this review. লি Note. Where the review relates to a further application e.g. renewal of planning permission or modification, variation or removal of a planning condition or where it relates to an application for approval of matters specified in conditions, it is advisable to provide the application reference number, approved plans and decision notice from that earlier consent. DECLARATION I, the applicant/agent hereby serve notice on the planning authority to review the application as set out on this form and in the supporting documents. I hereby confirm that the information given in this form is true and accurate to the best of my knowledge. JOHN A HUTTON Signature: Name: Date: 17/5/19 Any personal data that you have been asked to provide on this from will be held and processed in accordance with Data Protection Legislation.

(B) WE ASKED WHEN CONSIDER THE OVE APPLICATING THE PLANNER SHOULD TAKE INTO ACCOUNT THE SIMILAR EXTENSIONS CARRIED OUT IN CLOSE PROXIMITY! WE FEEL OUR PROPOSAL WOULD NOT LOOK OUT OF PLACE WITH VARIOUS EXTENSIONS CARRIED OUT ALREADY. WE HAVE ENGLOSED PHOTOGRAPHS OF EXTENSIONS MENTIONED IN OUR PRANNIC APPLICATION & REVIEW. PHOTOS/PICTURES ENGLOSED :



WE FEEL THAT AS THERE IS NO CHANGE TO THE VIEW ON FRINT ELEVATION OUR PROPOSAL WOULD NOT BE DETRAMENTAL TO THE STREET SCAPE. OUR NEIGHBOURS HOUSE WAS A BUNGALOW & NOW IS A 2 STOREY DETACHED DWELLER !?



73 Beech Avenue Newton Mears G77 5QR

19th May 2019

Dear Councillors

Appeal of planning decision for 73 Beech Avenue

We write to appeal the planning decision for 73 Beech Avenue, Newton Mearns. It is our understanding that the planning application was refused on the basis that we proposed a gable end at the back of the house.

Within the surrounding area, there have been numerous developments to traditional bungalows. The bungalow next door to ours was demolished and a 2 storey home built in its place. Our neighbours 3 doors down have a gable end as well as raising the roof height, and multiple side dormers. From our back garden, we can see four gable ends and there are many other examples in our street and the two streets either side – we have provided some pictures to illustrate.

It is our genuine intention to sympathetically improve the size and provision of our home which does not impose on our neighbours, whilst still producing a house that is in-keeping with the street and the surrounding area. It is with this in mind that we worked with our architect to design a gable end to maximise the accommodation upstairs, without the need for numerous side dormers. Indeed, only one side dormer has been proposed for bathrooms, with obscured glass windows, which we deliberately faced towards the double storey house beside us so it would not affect either of our neighbours' privacy.

We have designed the gable end at the back with a semi-pitched roof at the top, which matches our neighbour's design, and gives the illusion of a pitched roof from the roadside. Indeed, this will only be slightly visible from one side of our house as our neighbour's double storey house obscures the view of the back from the other side.

We have discussed our development with both our immediate neighbours who are fully in support of our plans.

We would urge you to consider our appeal on the basis that we are not asking for any radical changes to the house in comparison to other developments taking place, and have tried our best to maximise our home's potential with having the least impact to the design.

Many thanks

Yours sincerely



Danni and John Fitzpatrick

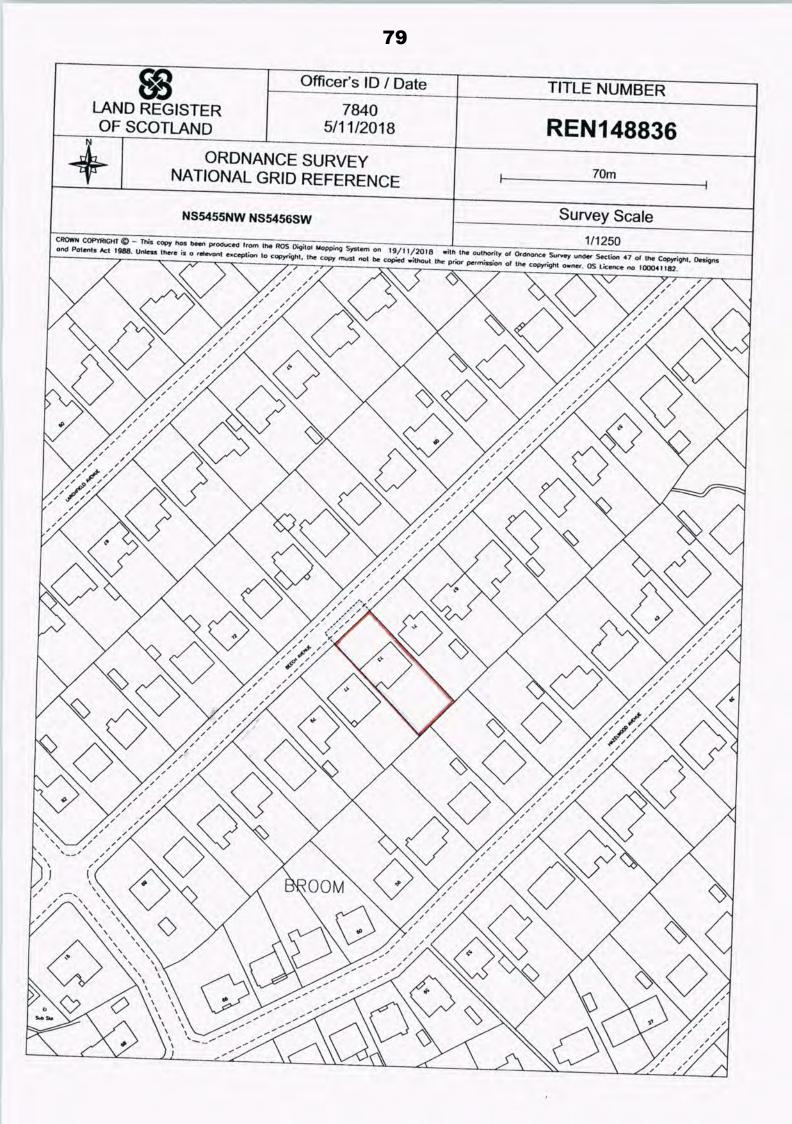
75

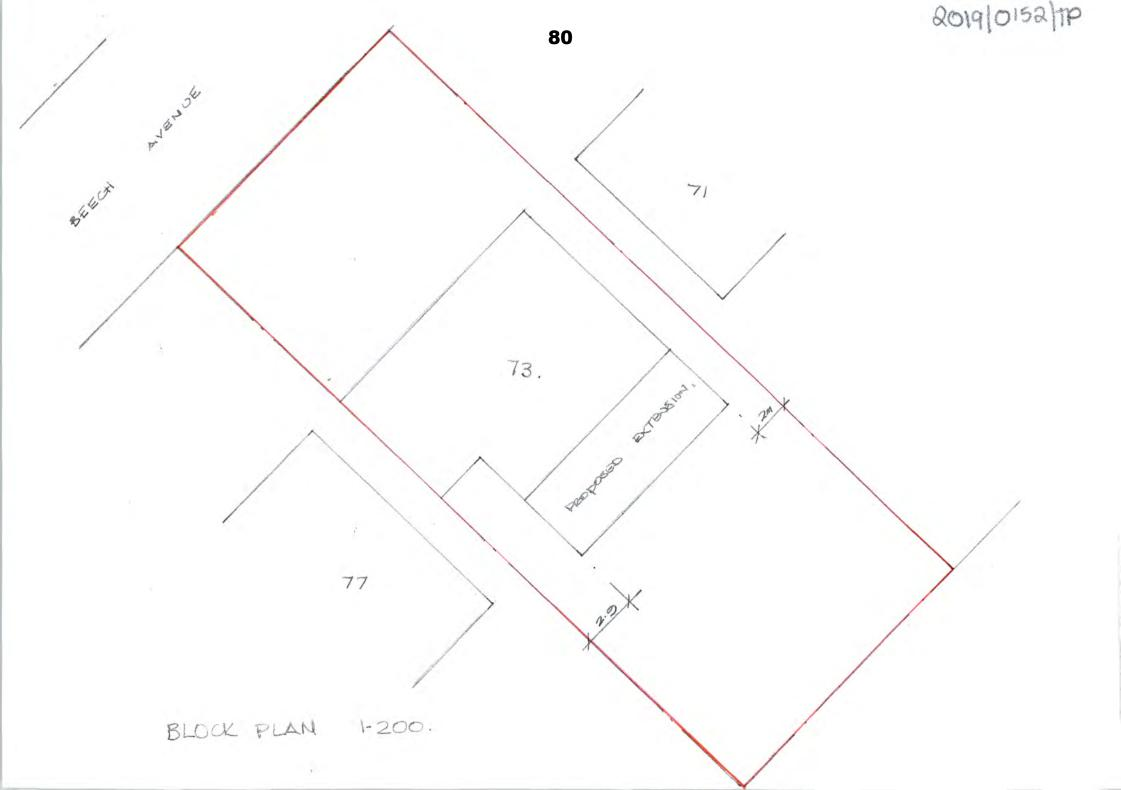


APPENDIX 5

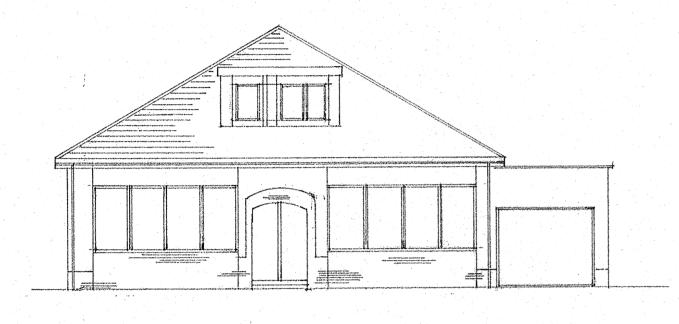
PLANS/PHOTOGRAPHS/DRAWINGS



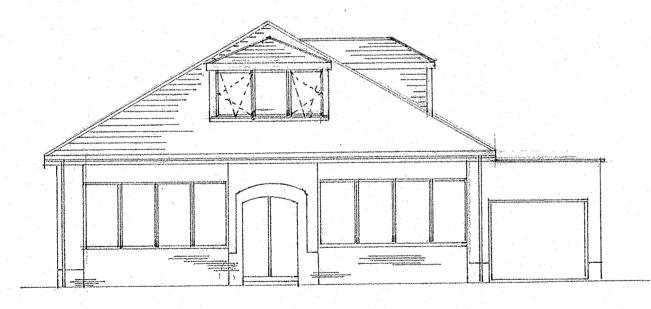




PROPOSED REAR 11/2 STOREY EXTENSION AT 73, BEECH AVE, NEWTON MEARN PER MR&MRS FITZPATRICK



EXISTING FRONT ELEVATION.



PROPOSED FRONT ELEVATION.

81

이 가장 정도 있는 것 같은 것 같	
	그는 사람은 정말 이 이야지 않는 것을 많이 같다. 것을 많은 것을 했다. 것을 같이 많은 것을 하는 것을 하는 것을 하는 것을 다 가지 않는 것을 다 있다. 것을 다 나는 것을 다. 나는 것을 다 나는 것을 다 나는 것을 다. 나는 것을 다 나는 것을 다 나는 것을 다. 나는 것을 것을 수 있다. 나는 것을 다. 나는 것을 것을 것 같이 않다. 나는 것 같이 않다. 나는 것을 것 같이 않다. 나는 것을 것 않다. 나는 것 않 않다. 나 않다. 나 않다. 나 않다. 나 않다. 나 않 않 않다. 나
	사람은 가장 가지 않는 것이 가지 않는 것이 가지 않는 것이 같다. 나는 것이 같은 것이 같이 나라 가지 않는 것이 같이
에는 사람들은 것은 것이 있는 것이 있는 것이 있는 것이 같은 것이 있는 것이 가지 않는 것이 있다. 가지 않는 것이 있는 것이 있는 것이 있는 것이 있는 것이 있는 것이 있다. 같은 것은 것은 것이 같은 것이 같은 것이 같은 것이 있는 것이 같은 것이 있는 것이 같은 것이 같은 것이 같은 것이 같은 것이 같은 것이 같은 것이 같이 있는 것이 같이 있다. 것이 있는 것이 있는	
이 같은 것을 하는 것이 가지 않는 것이 있는 것이 있는 것이 있는 것이 있는 것이 있다. 그는 것이 같은 것이 같이	
	· 그는 영화에 위해 수도 이 가지도 가장에 가지 않는 것을 통해 하는 것을 통해 주셨다. 이 것은 이 것은 것은 것은 것은 것은 것은 것은 것은 것을 하는 것은 것은 것은 것을 통해.
	말 없다. 여러 가지 않는 것 같아요.
	가 있는 것 같은 것이 있는 것이 있는 것 같은 것이 있는 것이 있다. 같은 것은 것은 것은 것이 있는 것이 같은 것이 있는 것이 같이 있는 것이 같이 있는 것이 같이 있는 것이 같이 있는 것이 있다. 같은 것은 것은 것은 것이 같은 것이 같은 것이 같이 있는 것이 있는 것이 있는 것이 있

REAR 1/2 STOREY EXTENSION AT 73, BEECH AVE, NEWTON MEARNS PER MR&MRS FITZPATRICK DATE :

SCALE : 1:100 DRG Nº : 4248/2. DATE : JAN 2019

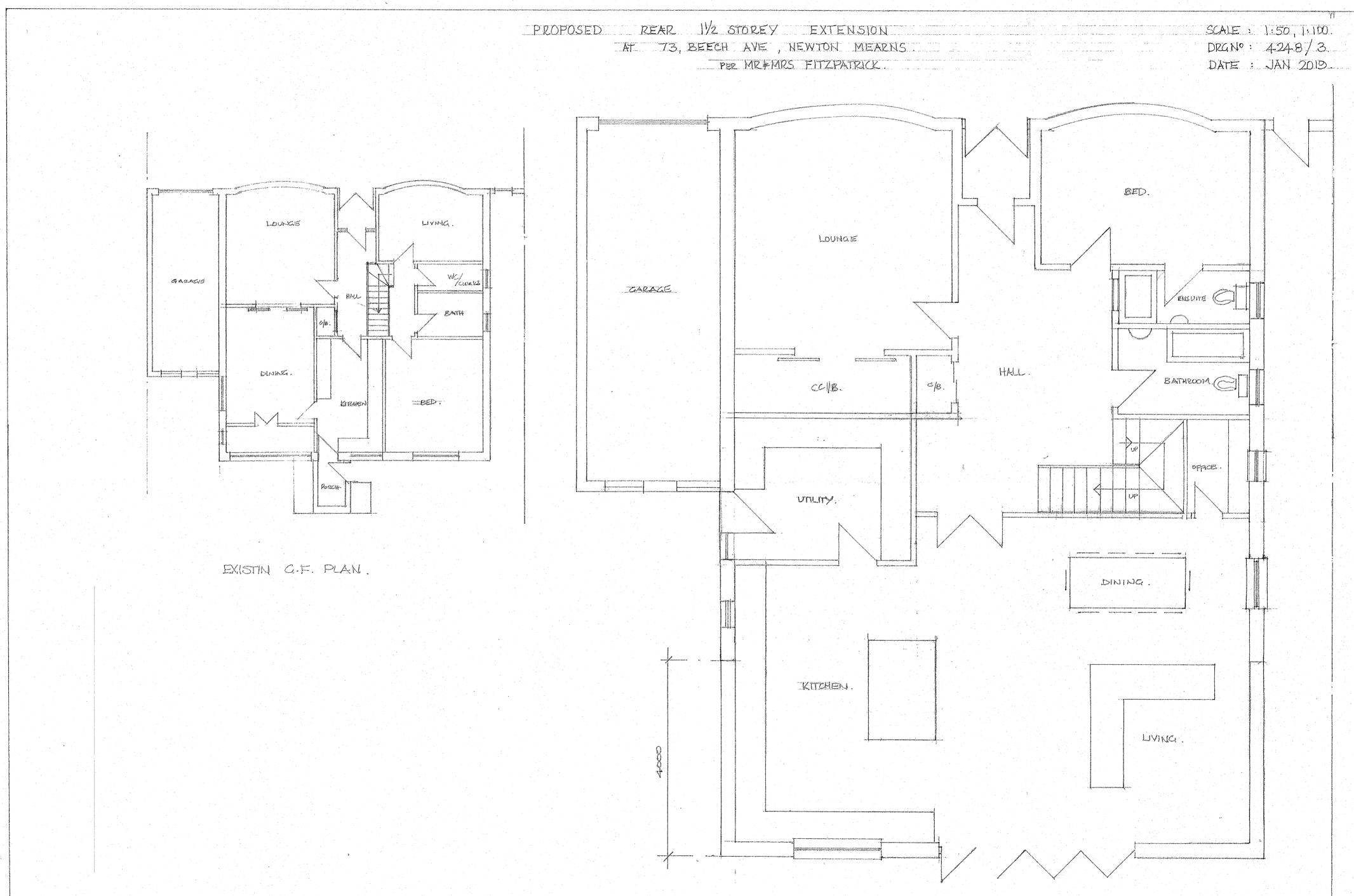


•

.

DRGNO: 4248/1 DATE : JAN 2019.

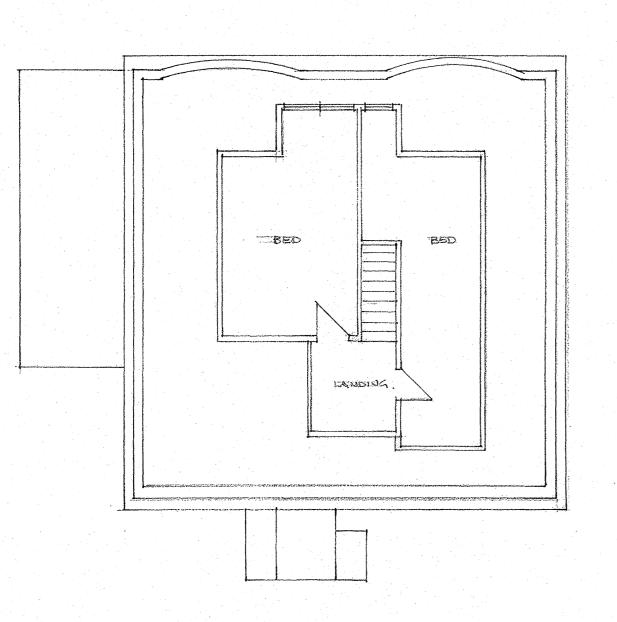
~



83

PROPOSED G.F. PLAN.

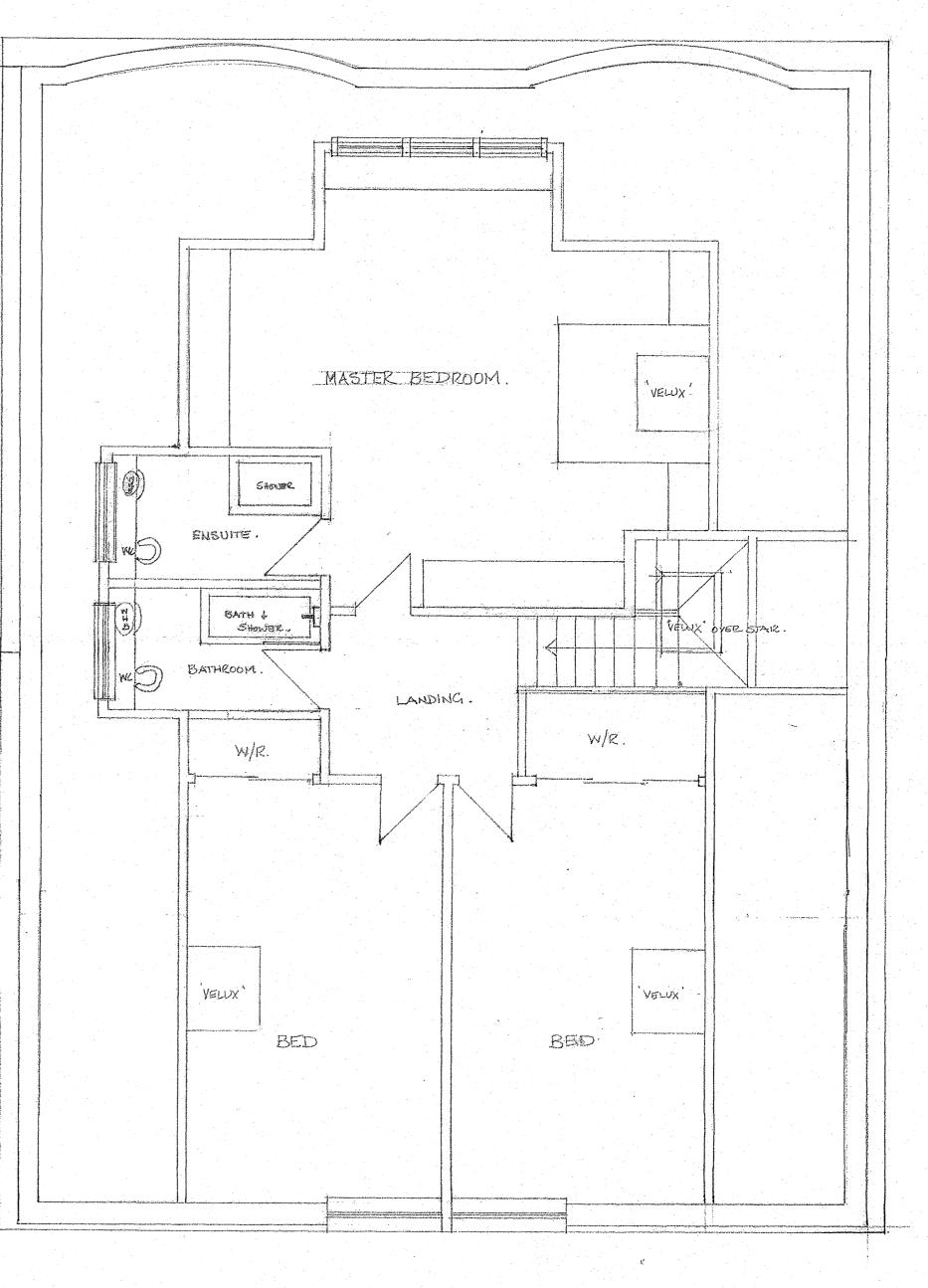
PROPOSED REAR 1/2 STOREY EXTENSION AT 73, BEECH AVE , NEWTON MEARNS. PER MRAMRS FITZPATRICK.



EXISTING IST FLOOR PLAN.

.

SCALE : 1:50 + 1:100 DRGNO: 4248/4 DATE : JAN 2019.



PROPOSED IST FLOOR PLAN